

# **Dover District**

# **Authority Monitoring Report 2019**

December 2019

# Contents

	Executive Summary	4
1	Introduction	6
2	Local Plan Progress	9
	New Dover District Local Plan	9
	Evidence Base Update	11
3	Monitoring of Current Policies	14
	Adopted Planning Policies	14
	Effectiveness of Development Management Policies	29
4	Five Year Housing Land Supply	35
	Five Year Housing Land Supply Calculation	35
5	Strategic Sites	38
	Dover Waterfont	38
	Dover Mid Town	38
	Connaught Barracks	39
	Whitfield Urban Expansion	40
	White Cliffs Business Park	40
6	Infrastructure	43
	Community Infrastructure Levy	43
	Monitoring S106 Agreements	43
7	Duty to Co-operate	48
	The Duty to Co-operate in Practice	48
	Community Consultation	51
8	Neighbourhood Planning	<b>53</b>
9	Conclusion	55
Α	ppendices	
1	Monitoring Indicators	57
2	Housing Information Audit 2018/19	65
3	Infrastructure Delivery Table	<b>79</b>

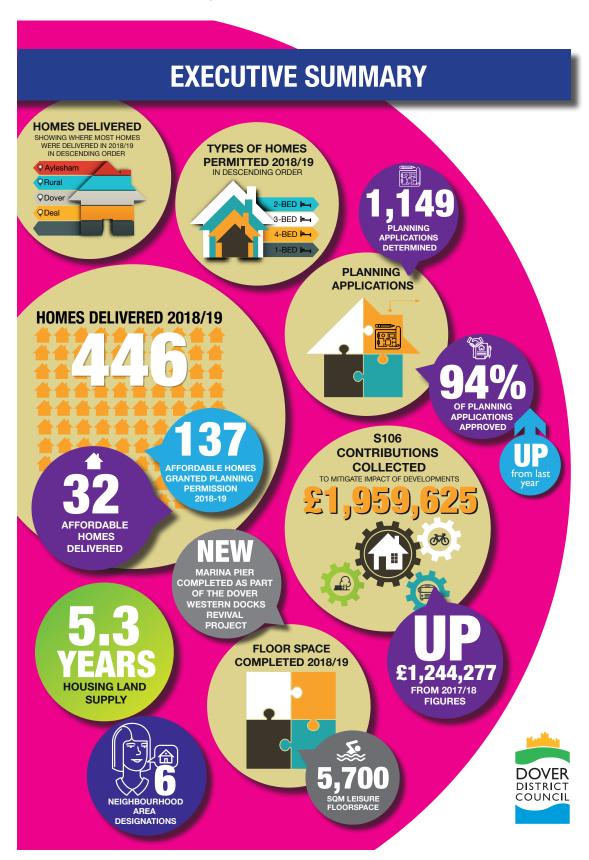
# Contents

4	Appendix 4	Parish	<b>Services</b>	and	<b>Facilities</b>		9	0
---	------------	--------	-----------------	-----	-------------------	--	---	---

# **Executive Summary**

### **Executive Summary**

#### **Executive Summary**



#### 5

# Introduction

### one Introduction

#### 1 Introduction

#### What is the Authority Monitoring Report?

- 1.1 This is the fifteenth AMR produced by DDC and covers a period from 1st April 2018 to 31st March 2019 (the monitoring period).
- **1.2** The AMR serves a number of purposes such as:
- Setting out the Council's progress against its Local Development Scheme, the Councils formal timetable for production of new planning documents.
- assessing the performance of the Council's current planning policies and to monitor the delivery of the Council's adopted Development Plan;
- monitoring the level of housebuilding that has been taking place in the District and review the Council's position in relation to future housing land supply
- monitoring progress of the delivery of the Council's strategic land allocations;
- monitoring the levels of development funding received for infrastructure provision;
   and
- setting out progress on compliance with the duty to co-operate and the preparation of neighbourhood plans across the District.
- 1.3 Copies of previous AMRs are available and can be downloaded via this link.

#### What are the key components of the Authority Monitoring Report?

- **1.4** The Council has a set of its own monitoring indicators in the adopted Core Strategy (see Appendix 1: Monitoring Indicators). The Government's Planning Practice Guidance (PPG) details various pieces of information which Local Planning Authorities (LPAs) should report annually.
- 1.5 The PPG states that local planning authorities must publish information at least annually that shows progress with Local Plan preparation; report any activity relating to the duty to cooperate; and show how the implementation of policies in the Local Plan is progressing. Furthermore, LPAs are encouraged to report as frequently as possible on planning matters to communities. This is important to enable communities and interested parties to be aware of progress.
- **1.6** LPAs can also use the AMR to provide up-to-date information on the implementation of any neighbourhood plans that have been made, and to determine whether there is a need to undertake a partial or full review of the Local Plan.
- 1.7 Regulation 34 of the Town and Country Planning (Local Planning) (England) Regulations 2012 sets out what information the reports must contain, although there is other useful information that can be set out. In particular, the report can highlight the contributions made by development, including section 106 planning obligations, Community Infrastructure Levy and New Homes Bonus payments, and how these have been used.

### one Introduction

**1.8** The AMR should be made publicly available.

#### Structure of the Authority Monitoring Report

**1.9** In light of the above, the structure of the AMR is as follows:

**Chapter 2: Local Plan Progress** - summarising the work undertaken to plan for the future of the district, as well as progress against the Local Development Scheme (LDS)

Chapter 3: Monitoring of Current Policies - reviewing the effectiveness of adopted planning policies as set out in the adopted Development Plan and detailing the progress regarding housing delivery, as well as employment floorspace and retail floorspace provision

Chapter 4: Five Year Housing Land Supply - setting out the Council's current position in relation to future housing land supply

**Chapter 5: Strategic Sites** - detailing an update on the progress of the Council's strategic sites set out in the adopted Development Plan

**Chapter 6: Infrastructure** - reviewing the Council's performance regarding the delivery of infrastructure required to support development and the Council's position relating to funding mechanisms such as the Community Infrastructure Levy (CIL) and developer contributions

**Chapter 7: Duty to Co-operate** - summarising progress in meeting the requirements of the Duty to Co-operate

**Chapter 8: Neighbourhood Planning** - summarising the work undertaken in preparing neighbourhood plans across the District

#### **2 Local Plan Progress**

- **2.1** Decisions on planning applications are taken in accordance with adopted planning policies, unless material considerations indicate otherwise. The Development Plan for the District comprises the following documents:
- Core Strategy (2010)
- Land Allocations Local Plan (2015)
- Worth Neighbourhood Plan (2015)
- KCC Minerals and Waste Local Plan 2013-2030 (2016)
- Saved Local Plan Policies (2002)
- Policies Map
- **2.2** The Council has also produced a number of Supplementary Planning Documents (SPDs) and guidance, which expand on policies in the Development Plan or cover specific areas of the District. Further information on these documents can be found <a href="https://example.com/here">here</a>.

#### **New Dover District Local Plan**

- 2.3 In March 2017, the Council's Cabinet made the decision to proceed with a review of the current Core Strategy (2010) and Land Allocations Local Plan (2015), and produce a new NPPF compliant District Local Plan. The new District Local Plan will cover the period up to 2040 and once adopted, will replace the existing adopted Development Plan Documents set out in paragraph 2.1.
- **2.4** The new District Local Plan will comprise:
- a vision for the future of the district;
- the amount of housing, employment and retail development needed in the district:
- strategic policies;
- site allocations; and
- policies map.

#### **Progress against the Local Development Scheme**

- **2.5** A revised LDS is going to Cabinet on the 2nd December 2019.
- 2.6 The Council is in the process of producing an updated LDS with an amended Local Plan timetable. For the purposes of this AMR progress has been measured against the timetable in the LDS agreed in May 2018.
- Table 2.1 sets out the timetable for the preparation of the documents in the current LDS (May 2018) and notes the Council's progress against meeting key milestones.

Table 2.1

Planning Document	Timetable	Progress Against Meeting Timetable
District Local Plan (including SA and HRA)	Reg 18 Consultation: July 2019 Reg 19 Consultation (publication): February 2020 Submission: August 2020 Examination: November 2020 Adoption: February 2021	Work is underway on the preparation of the District Local Plan.  The Council has commissioned a number of studies to support the preparation of the Local Plan (see below) and also undertook a 'call for sites' consultation from June to August 2017 inviting landowners and developers to put forward land for development for the Plan period (up to 2040). Work is underway to assess which sites are suitable to be allocated for development.  The proposed timetable for the District Local Plan has been adjusted to allow additional time for officers to assess the suitability of the high number of sites that have been put forward under the call for sites and to complete all of the other and related evidence base.
Statement of Community Involvement	Consultation: May-July 2018 Adoption: Sept 2018	The Statement of Community Involvement (SCI) was updated to reflect the changes introduced by the Neighbourhood Planning Act 2017. This was formally adopted September 2018.
Sandwich Walled Town Conservation Area Character Appraisal	Consultation: TBC/early 2019 Adoption: TBC	The progress of the appraisal has faced an unfortunate delay, but is currently being re-commissioned. The project will recommence in the autumn of 2018 with the intention to proceed to public consultation in early 2019.
Upper Deal Conservation Area Character Appraisal	Consultation: Nov/Dec 2018 Adoption: Feb/Mar 2019	The Deal Society has completed the second draft of the appraisal ready for public consultation. It is intended that the consultation will commence early in 2019.

#### **Evidence Base Update**

- 2.7 The NPPF (2019) places responsibility on each LPA when preparing their Local Plans with the following statement, "The preparation and review of all policies should be underpinned by relevant and up-to-date evidence. This should be adequate and proportionate, focused tightly on supporting and justifying the policies concerned, and take into account relevant market signals".
- **2.8** A summary of the Council's progress in preparing evidence base studies required for Plan-making are set out in table 2.2:

Table 2.2

Evidence Base Document	Completed	Ongoing				
Housing						
Strategic Housing Market Assessment	*					
Updated Strategic Housing Market Assessment		*				
Housing & Economic Land Availability Assessment		*				
Gypsies, Travellers & Travelling Showpeople Accommodation Needs Assessment		*				
Economy						
East Kent Growth Framework	*					
Economic Development Needs Assessment	*					
Retail & Town Centre Needs Assessment	*					
Transport						
Dover Transportation Study		*				
Deal Transportation Study		*				
Environment						
Sustainability Appraisal/ Habitats Regulation Assessment		*				
Dover Air Quality Study	*					
KCC Water for Sustainable Growth Study	*					
Strategic Flood Risk Assessment	*					
Landscape Character Assessment		*				

Evidence Base Document	Completed	Ongoing			
Green Infrastructure Strategy		*			
Open Spaces Strategy		*			
Other					
Indoor Sports Facility Strategy	*				
Review of Play Areas and Pitch Provision		*			

**2.9** Further information on the above evidence base documents can be found via the Council's <u>website</u>.

#### 3 Monitoring of Current Policies

- 3.1 This chapter provides an update on the Council's position in relation to targets set out in relevant policies from the adopted Core Strategy (2010) and Land Allocations Local Plan (2015). Additionally, this chapter reviews the use of adopted policies, including where decisions are appealed.
- 3.2 The following Red, Amber and Green (RAG) system has been used to monitor the performance of the adopted planning policies:

Red	Amber	Green
None or minimal progress has been made toward meeting the Core Strategy target	Progress has been made towards meeting the Core Strategy target however further work is required	The Core Strategy target has either been met or significant progress has been made

#### **Adopted Planning Policies**

Policy CP	Policy CP1: Settlement Hierarchy			
Core Strategy Target	Settlements need to maintain their range of facilities together with public transport links in order to maintain their position in the Hierarchy.			

- 3.3 It is important that local and village centres maintain their range of facilities to ensure their vitality and viability and therefore keep their position in the Settlement Hierarchy. Officers will continue to monitor the range of facilities across the Settlements within the district and report it in the AMR, to help inform the preparation of the new Dover District Local Plan. Appendix 4 attached to the AMR shows the results of the latest survey from 2018-19.
- **3.4** During the monitoring year Aylesham which is currently a proposed Rural Service Centre in the Settlement Hierarchy saw focused growth of 252 completions. The location of housing completions is explored more fully under Policy CP3 in this report.

Policy CP	2: Provision of Homes and Jobs Between 2006 - 2026	Performance Summary
Core Strategy Target	Provision will be made for the following:  Approximately 200,000 sqm of employment floorspace;  35,000 sqm of retail floorspace; and	

Policy CP	Policy CP2: Provision of Homes and Jobs Between 2006 - 2026				
	14,000 additional homes (of which 10,100 units to be delivered by 2026).				

**3.5** Table 3.1 below sets out the net gains in employment floorspace, retail floorspace and housing from 2006 (Core Strategy base date) to 2019 and total completions in the monitoring year (2018/19):

Table 3.1 Total Housing Completions

	Total Completions between 2006-2019	Total Completions 2018/19
Housing	4,458 units	446 units
<b>Employment Floorspace</b>	-69,187 sqm	1,864 sqm
Retail Floorspace	10,293 sqm	-6,194 sqm

#### Housing

- 3.6 Progress has been made regarding the delivery of housing across the district with a total net gain of 4,458 units between 2006/07 and 2018/19, which is 44% of the Core Strategy target of 10,100 homes to be delivered by (2026) as per the Core Strategy (2010).
- **3.7** Figure 3.1 below sets out the total housing completions between 2006 and 2019



Figure 3.1

- 3.8 Over the monitoring period 446 dwellings have been completed across the District (net). Furthermore, there are 3,876 dwellings that have planning permission, but are not yet started, and 626 dwellings are currently under construction, these should contribute towards maintaining the rate of housing completions in the District over the coming years.
- **3.9** Of the total completions, 334 (75%) were on Development Plan allocated housing sites, which is positive as it shows the sites in the Core Strategy and Land Allocations Local Plan are being delivered. Furthermore, 366 dwellings were completed on greenfield land and 80 dwellings were completed on brownfield land over the monitoring period, which is to be expected as paragraph 3.33 in the adopted Core Strategy (2010) sets out the expected contribution of greenfield land toward meeting overall requirements.
- **3.10** Of the dwellings granted permission over the monitoring year: 550 were houses, 171 were flats/ maisonettes and 7 were bungalows.
- **3.11** Further monitoring and analysis of housing provision across the District is explored in paragraphs 3.28 to 3.36. Additionally, the Council's latest position in relation to its five year housing land supply calculation is set out in Chapter 4: Five Year Housing Land Supply.

#### Self-build Register

- 3.12 The Self-Build and Custom Housebuilding Act 2015 requires relevant authorities, including District Councils, to keep a register of individuals and associations of individuals who are seeking to acquire serviced plots of land for self-build and custom housebuilding. The definition and operation of the register was prescribed by The Self-Build and Custom Housebuilding (Register) Regulations 2016 however superseded by the Self-Build and Custom Housebuilding Regulations 2016 from 1st October 2016. The Act 2015 requires that prescribed authorities must have regard to each register that relates to its area when carrying out its functions in relation to planning, housing, the disposal of any land of the authority and regeneration.
- 3.13 The Council's Self-Build Register went online at the start of April 2016. The Council has worked positively to raise awareness of the self-build agenda and in particular hosted a Community Housing and Self-build Conference in June 2018 to facilitate effective discussions between relevant stakeholders. In addition to this, the Council was awarded funding from the Government's Community Housing Fund to support communities to deliver new homes. As part of this, training events on matters including self-build development granted funding, as well as other relevant information is set out on the Council's website. The Council is in the process of reviewing its Self-Build Register with a view to introducing a charge, engaging on specific local Self-Build need and promoting plot availability.
- **3.14** As part of the Self-Build registration process relevant authorities are permitted to request information from applicants that can support a greater understanding of the nature of demand for self-build and custom housebuilding in their area. At present, the Council's register has 163 individuals and 6 associations (table 3.2). Within the Council's registration process, questions are asked whether the applicants have a local connection to Dover and if they are financial solvent to carry out self-build. Of the individuals and associations registered 115 stated they had a local connection, and 106 stated they were financially solvent. From the 169 applications the most preferred parish for self-build was Deal, and of the parishes 5 recorded no interest (table 3.3).

Table 3.2

Self-build need reported on the register						
	Base periods Total					
	April to 31.10.16 to 31.10.17 to 31.10.18 to 30.10.16 30.10.17 30.10.18					
Individuals	50	48	44	21	163	
Association	2	1	2	1	6	

Self-build need reported on the register					
Total	52	49	46	22	169

1. Time of reporting

**3.15** Both the Core Strategy (2010) and Land Allocations Local Plan (2015) predate the need for a Self-Build register, this means that currently the Council doesn't have a policy for the delivery of self-build plots. This however, will be a key consideration as part of the preparation of the new District Local Plan.

#### **Affordable Housing**

- **3.16** The provision of affordable housing in the district is a key response to pressures of housing affordability. Affordable housing can either be provided by the Council, other affordable housing providers, or registered social landlords operating locally. New affordable housing can either be the result of the direct construction of new properties (either as part of a development or a standalone development) or through the purchase of open market properties for use as affordable housing.
- **3.17** The Council's policy on affordable housing, DM 5 of the Core Strategy (2010), requires residential development of 15 or more dwellings to provide 30% of the total homes as affordable homes and for developments of between 5 and 14 dwellings to make a contribution towards the provision of affordable housing in the District. (1)
- **3.18** Table 3.3 sets out affordable housing completions in the District since 2006. During the monitoring period 32 affordable housing units were completed in the District.

Table 3.3 Affordable Housing Completions 2006-2019

Year	Total Housing Completions	Total Affordable Homes
2006/07	327	64
2007/08	342	15
2008/09	269	54
2009/10	262	112
2010/11	201	18
2011/12	227	67

<sup>1</sup> A recent Court of Appeal judgement upheld the government decision to exempt developments of 10 houses or fewer from section 106 of the Town and Country Planning Act 1990, which enables local planning authorities to seek contributions from developers to provide affordable housing and mitigate the impact of developments.

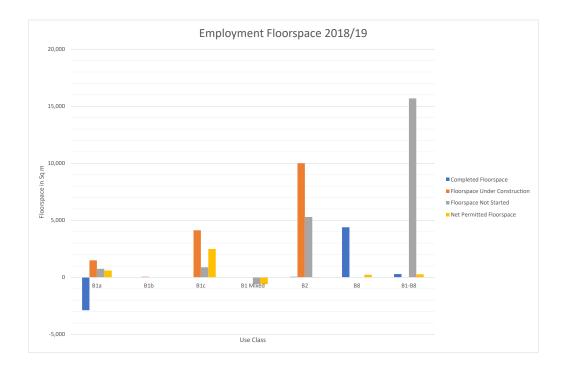
Year	Total Housing Completions	Total Affordable Homes
2012/13	228	96
2013/14	228	28
2014/15	344	110
2015/16	726	185
2016/17	406	78
2017/18	446	99
2018/19	446	32
Total	4,458	958

- **3.19** Over the monitoring period planning permission was granted for a further 137 affordable housing units which should help to maintain delivery of affordable housing in the future.
- **3.20** Further information on housing trends across the Dover District can be found in the Council's State of the District Report (2017) which can be downloaded via this link.

#### **Employment Floorspace**

**3.21** Figure 3.2 provides a district wide picture of the total employment floorspace (net figures) which has been completed, is under construction, has not started and has been permitted during the monitoring year (2018/19):



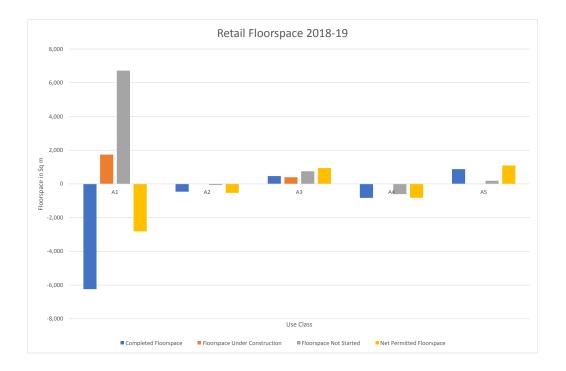


- 3.22 Floorspace within Dover is dominated by industrial uses, with the total B class employment floorspace amounting to approximately 603,000 sqm in 2012. Over the monitoring period a gross figure 7,288 sqm of employment floorspace (B1a, B2, B8 and B1-B8) was built and a gross figure of -5,424 sqm of employment floorspace (B1c and B2) was lost, either through demolitions or change of use; resulting in total net completions of 1,864 sqm.
- 3.23 Use class B8 (Storage or Distribution) saw the largest gross gain over the monitoring period due to the completion of a self-storage building at the White Cliffs Business Park. There are also large gains which are currently under construction (use class B1c) due to applications from Megger Ltd, in Dover and Discovery Park, Sandwich. The loss in use class B1a is due to the application for change of use and conversion of offices at Cambridge Terrace, Dover into residential units. The above chart demonstrates that there is a large quantity of committed development in employment floorspace that has yet to be delivered (22,037 sqm).
- **3.24** Further information on the economic trends across the District can be found in the Council's State of the District Report. This document can be downloaded via this <u>link</u>.

#### Retail Floorspace

**3.25** Figure 3.3 provides a district wide picture of the total retail floorspace that has been completed, is under construction, has not started and has been permitted during the monitoring year (2018/19):

Figure 3.3



3.26 The most significant change over the monitoring year is the loss of retail floorspace (use class A1). This can be attributed to the demolition of the Co-op store at Deal, a replacement foodstore on this site is currently under construction and the loss of the Co-op store at Dover through a change of use to a business incubator centre. A further 6,723 sqm of retail floorspace has not yet started. The other retail use classes show either moderate gains or moderate losses during the monitoring year. (2)

**3.27** The health of the District's main town centres (e.g. Dover, Deal and Sandwich) can be assessed by identifying the amount of vacant units in each area. Information on this work can be found in the Council's State of the District Report which can be downloaded via this link.

<sup>2</sup> Of the total floorspace not yet started, it should be noted that the proposed foodstore at Discovery Park, Sandwich, 4,830 sqm - expired during the monitoring year.

Policy CP3: Distribution of Housing Allocations		Performance Summary
Core Strategy Target	Land will be allocated to meet the housing provisions of Policy CP2 in accordance with the following distribution:  Dover: 70%  Deal: 10%  Sandwich: 5%  Aylesham: 7%  Rural: 8%	

**3.28** Figure 3.4 below shows the number of completions by settlement, illustrating the pattern of development across the district over the monitoring period:

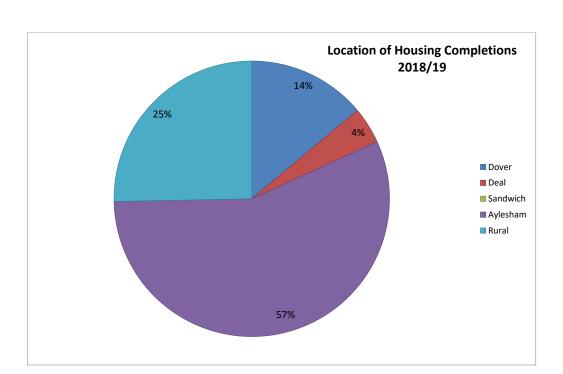


Figure 3.4

**3.29** There were 252 completions in Aylesham, 113 in rural areas, 62 in Dover, 19 in Deal and 0 completions in Sandwich during 2018-19.

**3.30** Figure 3.5 below shows the distribution of housing identified in the Core Strategy policy CP3 and figure 3.6 shows the actual location of housing completions by settlement from 2006 (Core Strategy base date) to 2019 for comparison.

Figure 3.5

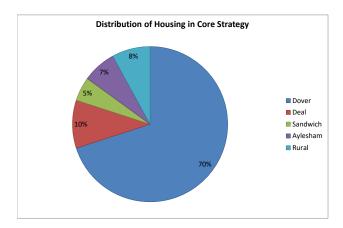
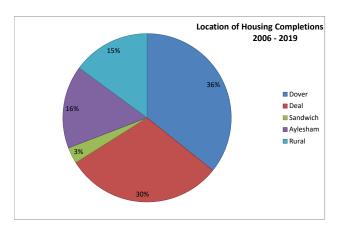


Figure 3.6

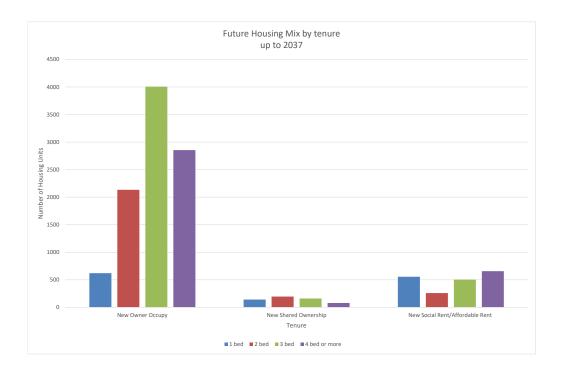


**3.31** During the period between 2006 - 2019 it can be seen that Dover saw 36% of all housing completions, Deal 30%, Aylesham 16%, rural areas 15% and Sandwich 3%. Therefore Deal, Aylesham and the rural areas have seen a higher number of completions than was planned for in Policy CP3 and Dover and Sandwich have seen fewer housing completions as a proportion of planned growth. Although Dover still had the most housing completions overall which is in accordance with Policy CP3.

Policy CP	4: Housing Mix, Quality & Design	Performance Summary
	The original proportions of Policy CP4 (as outlined in the adopted Core Strategy 2010) have been adjusted by market information including the 2017 Strategic Housing Market Assessment (2017) and are as follows:	
	Owner occupied dwellings	
	1-bed homes: 4.3%, 2-bed homes: 19.7%, 3-bed homes: 43.7%, 4-bed homes: 32.3%	
Core	Shared Ownership	
Strategy Target	1-bed homes: 24.4%, 2-bed homes: 34.1%, 3-bed homes: 27.8%, 4- bed homes: 13.7%	
	Affordable Rent/Social Rent	
	1-bed homes: 28.2%, 2-bed homes: 13.1%, 3-bed homes: 25.5%, 4-bed homes: 33.2%	
	These updated proportions should now be used to inform decisions on the housing mix of development proposals seeking planning permission.	

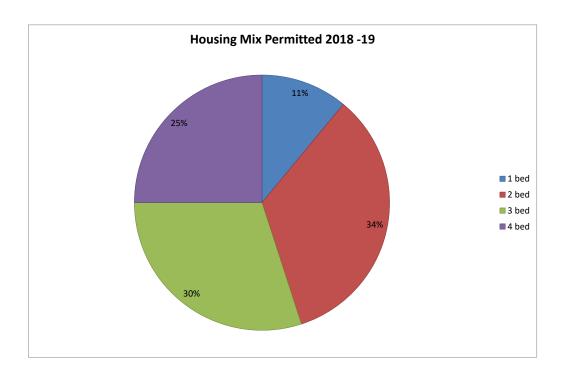
**3.32** Figure 3.7 shows the future housing mix by tenure as identified in the SHMA 2017.





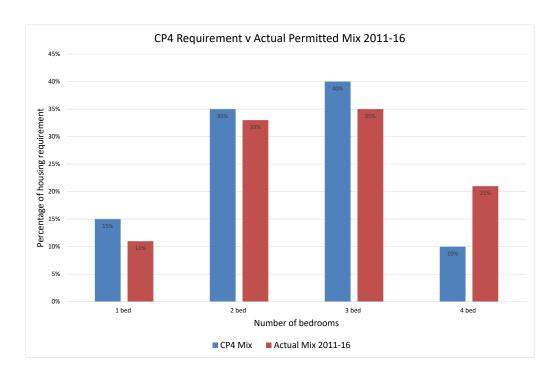
- **3.33** It can be seen in figure 3.7 that a different housing mix is required in each tenure to meet future requirements. In the owner/occupy category more 3 and 4 bed units will be needed, in the affordable rent category more 4 bed and 1 bed units will be required and in shared ownership more 2 and 3 bed units.
- **3.34** Figure 3.8 shows the housing mix that was permitted during the monitoring year 2018-19.





- **3.35** Of the housing units permitted during the monitoring year 246 (34%) housing units were 2 bedrooms, 215 (30%) were 3 bedrooms, 181 (25%) were 4 bedrooms and 83 (11%) were 1 bedroom.
- **3.36** Figure 3.9 illustrates the housing mix permitted between 2011 and 2016 against the required mix in Policy CP4.

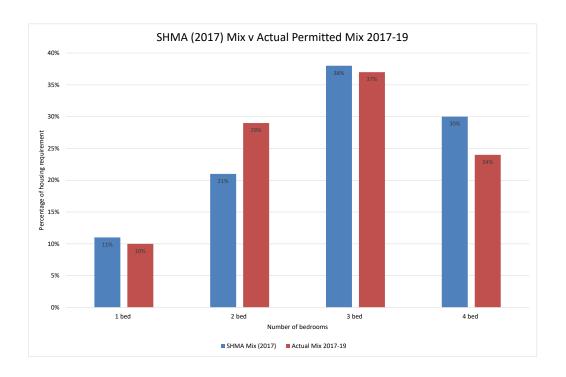




3.37 The chart shows over this period more 4 bedroom homes have been permitted as a proportion of the housing mix and fewer 1, 2 & 3 bedroom homes as a proportion of the housing mix than policy requirements. Although more 3 & 2 bedroom homes have been permitted overall which is in compliance with the Policy CP4.

**3.38** Figure 3.10 plots the actual permitted mix between 2017 - 2019 against the adjusted housing mix identified in the SHMA (2017).





3.39 The chart shows that over this period more 2 bedroom homes have been permitted than is required in the adjusted housing mix (SHMA 2017) and fewer 4 bedroom homes have been permitted. It is however anticipated the mix will begin to better reflect the housing mix as set out within the 2017 SHMA as more permissions are granted in accordance with the SHMA.

Policy CP7: Green Infrastructure Network		Performance Summary
Core Strate Targe	To protect and enhance the integrity of the existing network of green infrastructure through the lifetime of the Core Strategy. The Council will work with its partners to develop the Green Infrastructure Framework and implement proposed network improvements	

**3.40** Policy CP7: Green Infrastructure Network combined with Policy DM27: Provision of Open Space continues to provide useful guidance. During the monitoring year (2018/19) various play areas have been improved across the district including Phase 2 of the play area at Kingsdown Recreation Ground incorporating a 'zip wire' and the new skate park at Station Field Aylesham.

- **3.41** In addition, the adopted Parks and Open Spaces Strategy placed a very high priority on raising standards and capacity at the District's most popular park, Kearsney Abbey. The Heritage Lottery and Big Lottery funding awarded a £3 million grant to restore Kearsney Abbey and Russell Gardens. This was awarded in July 2016 and DDC is in the delivery stage of the phased project which runs until June 2020.
- **3.42** The Council is currently reviewing its existing guidance as part of the preparation of the evidence base required to support the new Dover District Local Plan in working to protect and enhance the green infrastructure network across the District. Further information on these studies can be found in Chapter 2: Local Plan Progress.
- **3.43** Information on environmental projects across the District can be found in the Council's State of the District Report (2017) which can be downloaded via this link.

Policy LA1	: Provision for Gypsies, Travellers and Travelling Showpeople	Performance Summary
Core Strategy Target	Allocate site(s) to meet the additional need for an additional 17 pitches	

- **3.44** Since the adoption of the Land Allocations Local Plan 2015, 17 Gypsy and Traveller pitches have been permitted, either through the grant of planning permission or at appeal.
- 3.45 In 2017, the Council commissioned Arc4 to undertake a Gypsies, Travellers and Travelling Showpeople Accommodation Needs Assessment (GTAA 2018) to provide an up to date picture of current provision and activity across the District as well as an assessment of future need during the plan period (up to 2037). The GTAA 2018 concludes that for the full Local Plan period (2014 to 2037) the GTAA has identified a cultural need for 30 pitches and a Planning Policy for Traveller Sites (PPTS) need for 18 pitches. However, taking into account; potential turnover on local authority sites and opportunities for additional capacity, this would result in a residential cultural need for 12 pitches and PPTS need is addressed.
- **3.46** In summary the GTAA 2018 states that the Gypsy and Traveller need can be met through existing site turnover and additional capacity on existing sites. Work is currently underway to identify the pitch capacity of sites that form the conclusion within the GTAA 2018 and sites that have been granted planning permission to determine whether there is a need to allocate land for Gypsy and Traveller need within the new Local Plan.

#### **Effectiveness of Development Management Policies**

3.47 One way to assess the effectiveness of policies is to examine how often each policy is referred to as a 'reason for refusal'. If a policy can confidently be used to refuse a proposal – knowing that it may be challenged at appeal – it indicates that it

remains useful. However, it should be noted that some policies relate to very specific uses or individual sites. These are unlikely to be used often, but that does not in itself mean that they are ineffective.

**3.48** During the monitoring year, 1,149 planning applications were determined. This figure includes: Full, Listed Building Consent, Outline, Reserved Matters and Prior Approvals. Of these, 94% (1,080 planning applications) were approved and 6% of applications (69 planning applications) were refused.

#### Planning Application Refusals

- **3.49** The planning application refusal notices issued over the monitoring year have been examined to see which policies are used most frequently to refuse planning applications.
- **3.50** Table 3.4 shows the most frequently used policies in descending order.

Table 3.4 Use of Development Plan Policies in Planning Application Refusals

Policy Reference	Description	Percentage of times used in refusals
DM15	Protection of the Countryside	38%
DM1	Settlement Boundaries	38%
DM11	Location of Development and Managing Travel Demand	23%
DM16	Landscape Character	22%
CP1	Settlement Hierarchy	12%
DM4	Re-Use or Conversion of Rural Buildings	6%
	Kent Design Guide	3%
	AONB (1) Management Plan	3%
CO5	Undeveloped or Heritage Coasts	3%
DM3	Commercial Buildings in the Rural Area	1%
DM5	Provision of Affordable Housing	1%
DM9	Accommodation for Dependent Relatives	1%
DM13	Parking Provision	1%
DM25	Open Space	1%

Policy Reference	Description	Percentage of times used in refusals
CP6	Infrastructure	1%
CP7	Green Infrastructure Network	1%
ER6	Light Pollution	1%
DD21	Horse Related Development	1%
LA8	Land in Coombe Valley	1%
	Conservation of Habitats & Species Regulation	1%

- Area of Natural Beauty
- 3.51 The most commonly used policies cited in refusals relate to the protection of the countryside and location of housing. The top five most frequently used policies have remained unchanged from the previous monitoring year indicating that these policies are still relevant and influential in determining planning applications. It should be noted that some of the policies cited in planning refusals will only be applicable in a limited number of applications for example DM5 Provision of Affordable Housing and LA8 Land in Coombe Valley and their use will be lower. The analysis provided here shows the overall policy use in percentage terms and is not proportionate to how many times the individual policies are applicable.
- 3.52 In conjunction with development plan policies the NPPF is cited by officers in reasons for refusal, with 35 refusals during the monitoring year relying solely on the framework. Table 3.5 displays the most frequently cited 5 paragraphs of the NPPF (2012) in descending order.

Table 3.5 Use of NPPF (2012) in Planning Application Refusals

NPPF Paragraph	Section of NPPF	% of times cited in refusals
Para 17	Core Planning Principles	20%
Para 56	Chapter 7 - Requiring Good Design	13%
Para 64	Chapter 7 - Requiring Good Design	13%
Para 61	Chapter 7 - Requiring Good Design	10%

NPPF Paragraph		% of times cited in refusals
Para 58	Chapter 7 - Requiring Good Design	7%

- 3.53 Table 3.5 demonstrates that the NPPF is being frequently used in policy refusals. The most frequently used paragraph of the NPPF (para 17) relates to the 12 Core Planning Principles and contains overarching principles to be applied to all planning applications. Following this, the most used paragraphs (56, 64, 61 & 58) all relate to design. This reflects that the Core Strategy (2010) does not have any design-led policies.
- 3.54 The NPPF was revised during the monitoring year in July 2018 and some further minor changes were added in February 2019. Please see table 3.6 to see how the revised NPPF is being used in policy refusals.

Table 3.6 Use of NPPF (2019) in Planning Application Refusals

NPPF Paragraph Number	Section of NPPF	% of times cited in refusals
127	Achieving well-designed places	64%
170	Conserving and enhancing the natural environment	32%
130	Achieving well-designed places	27%
8	Achieving sustainable development	12%
172	Conserving and enhancing the natural environment	10%

- **3.55** Similarly, to the NPPF 2012, sections of the revised framework that relate to design are being used frequently when refusing planning applications. Additionally, sections of the NPPF concerning conserving and enhancing the natural environment are also cited regularly which was in part due to the conflict between the 2018 revision of the NPPF and People Over Wind case. This conflict was resolved by the 2019 revision of the NPPF.
- 3.56 Overall, it can be considered that the Council's policies in conjunction with the NPPF are being used effectively to refuse inappropriate development in the district. As part of the Local Plan Review process the Council will give consideration

to drafting new policies in areas where the development plan is currently silent and where there is a strong reliance on the NPPF in planning application refusals for example some locally distinctive design policies.

3.57 42 planning appeals which were determined during the monitoring year have been examined to see which policies and paragraphs of the NPPF have been cited most frequently in Planning Inspectors decisions. Table 3.7 shows the top policies (of the adopted Development Plan) or paragraphs of the NPPF that were the most commonly cited:

Table 3.7 Use of Policies/NPPF Paragraphs in Planning Appeals 2018/19

Policy/NPPF Paragraph	Description	% of times cited in refusals
DM15	Protection of the Countryside	48%
DM1	Settlement Boundaries	45%
Paragraphs 56 & 64 (NPPF 2012)	Requiring good design	
Paragraph 127 (NPPF 2019)	Achieving well-designed places	33%
Paragraph 11 (NPPF 2012) Paragraph 14 (NPPF 2019)	The presumption in favour of sustainable development	24%
DM16	Landscape Character	24%
Paragraphs 170, 172 & 177 NPPF 2018/19	Conserving and enhancing the natural environment	21%
DM11	Location of Development and Managing Travel Demand	16%
CP1	Settlement Hierarchy	14%

**3.58** The above table demonstrates that the Planning Inspectorate has continued to give weight to DM15 and DM1 though relying upon the NPPF for refusals on design grounds.

# Five Year Housing Land Supply

# four Five Year Housing Land Supply

#### 4 Five Year Housing Land Supply

- **4.1** The Revised National Planning Policy Framework (NPPF) states (paragraph 73) that local planning authorities (LPAs) should identify and update annually a supply of specific deliverable sites sufficient to provide a minimum of five years' worth of housing against their housing requirement set out in adopted strategic policies.
- **4.2** The five-year housing land supply calculation is a comparison between the anticipated supply of new homes against the number of new homes that are required to be built within the district in the next five years.
- **4.3** A formal assessment is conducted on five-year housing land supply annually, with a year start date of April 1st to March 31st. The relevant five-year period is currently April 2018 to March 2023.
- **4.4** Using the net housing figures, the assessment demonstrates that at 1st April 2018 the Council has a five-year land supply. At this point in time there is **5.30 years of supply** which equates to a surplus of 200 dwellings once an additional 5% buffer has been taken into account to ensure choice and competition in the market for land.
- **4.5** It is anticipated that the Council will have a Housing Delivery Test <sup>(3)</sup> (HDT) result of 92%. This will allow a 5% buffer to continue to be applied to the five year housing supply calculation. A further consequence however is that an action plan setting out the measures the Council will take to improve the supply of housing will need to be produced within 6 months of the formal publication of the results by MHCLG.

#### **Five Year Housing Land Supply Calculation**

**4.6** The five-year housing land supply figures across Dover District are summarised in table 4.1 below:

Table 4.1 5 year Housing Land Supply Calculation 2018/19

5 year Housing Land Supply Calculation 2018/19		
Housing Requirement	A. Housing target for 5-year period (629 dpa x 5)	3,145
	B. Plus the buffer of 5% requirement	157
	C. Total housing requirement	3,302 units
Supply	D. Non-major applications	480
		•

<sup>3</sup> The HDT is a formal annual measurement of housing delivery in the area of relevant plan-making authorities expressed as a percentage of the number of net homes delivered against the number of homes required over a rolling three year period

## four Five Year Housing Land Supply

5 year Housing Land Supply Calculation 2018/19			
	E. Major applications with full planning permission	1,131	
	F. Major applications with outline planning permission	1430	
	G. Allocated sites	323	
	H. Windfall allowance	138	
	I. Total housing supply	3,502 units	
	J. Housing supply surplus (I-C)	200	
Total	K. Total 5-year supply (Total Housing Supply (3,502) / Requirement (3,302) x 5 years)	5.30 years	

- **4.7** Further information on the Council's methodology in determining its five-year housing land supply calculation can be found via the Council's website.
- 4.8 In addition, the monitoring of annual housing land supply forms part of the Kent County Council Housing Information (HIA). Dover District Council, along with the 11 other Kent local authority districts and Medway Unitary Authority provide information on our current housing land supply as at 31 March each year. This includes the most up-to-date current trajectory of housing sites across the full plan period. A copy of Dover's HIA submission is provided at Appendix 2.

# Strategic Sites

#### **5 Strategic Sites**

**5.1** The Council is in the process of delivering a number of strategic sites across the district that are allocated in the Core Strategy (2010). This chapter provides an update on the progress being made to deliver these sites.

#### **Dover Waterfont**

Policy CP8: Dover Waterfront		Performance Summary
Core Strategy Target	Policy CP8 of the Core Strategy (2010) allocates the Dover Waterfront site for a mixed use scheme including retail (A1 uses up to 20,000 square metres floorspace), restaurants, cafés and drinking establishments (A3 and A4 uses up to 7,000 square metres), assembly and leisure (D2 uses up to 15,000 square metres), residential (C3 use of at least 300 homes), offices (B1) and hotel (C1) uses.	

- 5.2 In view of the importance and complexity and to enable communities to help shape the proposals for the Dover Waterfront, there is a need for development to be proceeded by the preparation of a masterplan (criterion i of Policy CP8). Alongside the masterplan it has been identified that there is a need for a public realm, environmental and highway improvement strategy for Dover Waterfront to the Town Hall (via the Market Square) and Dover Priory Railway Station to the York Street junction with Townwall Street.
- 5.3 Officers from DDC have been working in partnership with Dover Harbour Board, a landowner, a range of stakeholders and local organisations on proposals for the Dover Waterfront area. The work, which will now be incorporated into the Local Plan, will create a mixed use development that will complement and build on the momentum generated by the opening of the St James's development. It will improve connections with the town centre and create a continuous commercial area stretching from the St James's development to the seafront. The site's location offers a unique opportunity to create a mixed waterfront development but it also brings with it the challenge associated with bringing forward a regeneration scheme next to a busy trunk road in a manner that complements the town centre.

#### **Dover Mid Town**

Policy CPS	e: Dover Mid Town	Reference Summary
Core Strategy Target	Policy CP9 of the Core Strategy (2010) allocates the Dover Mid Town area for mixed use development of C2 uses (residential institutions), C3 uses (residential of at least 100 homes), A1 shop uses, A3 restaurant and café uses and A4 drinking establishment uses (of up	

Policy CPS	9: Dover Mid Town	Reference Summary
	to 15,000 square metres), D1 (non-residential institutions), the redevelopment of South Kent College (around 5,000 square metres), and parking to serve the development and the town centre.	

- 5.4 The development of Dover Mid Town area is considerably behind the milestones set in the delivery programme in the Core Strategy (2010) which estimated that plans and construction phases of this area would now be complete. However, there are a number of challenges in the development of the Mid Town site due to complex land ownership and physical constraints on site as part of this area falls within flood zone.
- 5.5 Some initial master-planning work has been undertaken by a company called Periscope who won a recent RIBA competition to look at the potential development opportunities for the site. One of the ideas in this work, that needs to be tested is to widen the River Dour which could create wildlife and biodiversity benefits alongside increasing flood storage capacity. Further discussions need to be undertaken to establish if this idea has any merit.

#### **Connaught Barracks**

Policy CP10: Connaught Barracks		Performance Summary
Core Strategy Target	Policy CP10 of the Core Strategy (2010) allocates the former Connaught Barracks complex for residential development (C3 use), with 500 dwellings planned for the site.	

- 5.6 Homes England has transferred the ownership of two parts of the former Connaught Barracks site (Fort Burgoyne and the former training area) to the Land Trust.
- **5.7** Progress is being made to bring forward the rest of the site:
- A reserved matters application has been granted for the Officers' Mess site for 64 units and work has commenced on site.
- An outline planning application has been submitted, but not yet determined, for the remainder of the Connaught Barracks site for up to 300 units.
- The buildings on the site have now all been demolished to facilitate the release of the land for residential development;
- Homes England are undertaking further work on utilities;

5.8 The development of Connaught Barracks is considerably behind the timescales set out in the delivery plan in the Core Strategy (2010), mainly due to its complex nature and infrastructure issues set in a sensitive setting. Whilst it is good news that work has commenced on site it is important that the remainder of the site is determined and work can commence.

#### **Whitfield Urban Expansion**

Policy CP11: Whitfield Urban Expansion		Performance Summary
Core Strategy Target	Policy CP11 of the Core Strategy (2010) allocates the site to the west, north and east of Whitfield for an urban expansion comprising of at least 5,750 homes supported by transport, primary education, primary health and social care, utility services and green infrastructure together with retail, financial and professional offices, eating and drinking establishments (Use Classes A1 to A5).	

- 5.9 The Whitfield Urban Expansion (WUE) SPD was adopted by the District Council in April 2011. Outline planning permission for 1,250 homes has been granted under Phase 1 of the WUE.
- **5.10** A total of 90 dwellings is now complete under sub phase 1a. In addition;
- A reserved matters application (part of phase 1b) for 32 dwellings was granted planning permission during the monitoring year.
- A further reserved matters application (phase 1a) for 26 dwellings was granted planning permission during 2018-19.
- Work is now underway on the site south side of Singledge Lane for 133 units with the first completions being anticipated during the monitoring 2019-20.
- **5.11** Whilst the construction of a new roundabout on the A256 and progress on site is now being made to deliver an initial sub phase of Phase I is extremely positive news, it must be acknowledged that the overall timetable for the delivery of the WUE is behind schedule and the phasing of the WUE will need to be reconsidered as part of the Local Plan Review.

#### White Cliffs Business Park

Policy LA2: White Cliffs Business Park		Performance Summary
Core Strateg Target	This site is allocated for employment development. Planning permission for Phases II and III will be permitted provided that relevant criteria is adhered to.	

- 5.12 The White Cliffs Business Park is a key employment allocation and in turn one of the key sources of employment in the District. Progress has been made regarding attracting new businesses and future development to the business park and in recent years planning permission has been granted for the following developments:
- new Dover Leisure Centre comprising 5,700 sqm of leisure floorspace (DOV/17/00305) located in Phase 2 was opened in February 2019.
- a 5,040 sqm Lok 'n' Store unit (B8 use class) which opened in December 2018 (DOV/17/00823).
- an application for the erection of a church, providing 957 sqm of (use class D1) floorspace was granted permission during the monitoring year.
- during 2018-19 work started on a two-storey building incorporating a car showroom at Perry's Whitfield.
- **5.13** Further information on key regeneration projects across the District can be found in the Council's State of the District Report (2017) which can be downloaded via this <u>link</u>.

#### 42

## Infrastructure

#### **6 Infrastructure**

**6.1** Policy CP6: Infrastructure in the adopted Core Strategy (2010) sets out what infrastructure is to be provided in the district over the Plan period. Appendix 3 indicates what infrastructure has been delivered to date, which projects are in the process of being delivered, and which have not yet been delivered.

Policy CP6: Infrastructure		Performance Summary
Core Strategy Target	Development that generates a demand for infrastructure will only be permitted if the necessary infrastructure to support it is either already in place, or there is a reliable mechanism to ensure that it will be provided at the time it is needed. In determining infrastructure requirements applicants and infrastructure providers should first consider if existing infrastructure can be used more efficiently, or whether demand can be reduced through promoting behavioural change, before proposing increased capacity through extending or providing new infrastructure	

#### **Community Infrastructure Levy**

- **6.2** The Community Infrastructure Levy (CIL) was introduced to allow local authorities to raise funds from developers undertaking new building projects in their area. CIL is in effect a levy used by local authorities to fund the provision of local or sub-regional infrastructure.
- **6.3** As it stands, the Council does not operate a CIL, but funding sources for infrastructure delivery will be investigated as the preparation of the new District Local Plan advances and the Council will continue to work closely with partners to address existing deficiencies and secure appropriate levels of funding.

#### **Monitoring S106 Agreements**

- 6.4 The Council has established a system which monitors the progress of developments to ensure that S106 contributions are collected when they reach the relevant triggers. The Council records and manages income received from S106 agreements to ensure that these financial contributions are spent in a timely and effective manner.
- 6.5 Over the monitoring period the Council collected £1,959,625 in S106 contributions from developments across the district. Of this figure, Dover District Council retained £971,612 to assist in the delivery of: affordable housing, the Thanet Coast SPA Mitigation Strategy, funding for a Community Development Officer for Aylesham Garden Village, public realm management, sustainable transport, children's

equipped play space and open space. The remainder of the contributions were passed to Kent County Council for the delivery of primary and secondary education, libraries, community learning and youth centre contribution.

- 6.6 The overall amount of S106 funds collected in the monitoring year was £1,244,187 higher than last year. Due in part to sizeable contributions received from the development at Singledge Lane, Whitfield and the Aylesham Village Expansion. Dover District Council also retained £366,394 more in contributions than last year.
- 6.7 Notable expenditure of S106 contributions by the Council within the monitoring year include £37,500 passed to Eastry Parish Council to provide community facilities, £95,000 to provide bus services from the Timperley Place development in Sholden, £15,672 to Aylesham Parish Council to support the Skate Park project and £5,351 to Woodnesborough Parish Council towards a new play area.
- **6.8** Table 6.1 illustrates which sites have contributed towards infrastructure delivery within the district over the monitoring year.

Table 6.1

Date	Development	Category	Amount (£)
09/10/2018	DOV/07/01081  Aylesham development	Public Realm Management	228,583
01/03/2019	DOV/07/01081  Aylesham development	Public Realm Management	117,234
13/11/2018	DOV/07/01081  Aylesham development	Community Development Officer	19,117
09/10/2018	DOV/07/01081  Aylesham development	Youth Provision	9,715
09/10/2018	DOV/07/01081  Aylesham development	Sustainable Transport	224,773
18/12/2018	DOV/07/01081  Aylesham development	SPA contribution	11,902

Date	Development	Category	Amount (£)	
02/07/2018	DOV/10/01012  Timperley Place, Church Lane, Sholden  Bus Service contribution		67,141	
15/11/2018	DOV/13/00261  Land at the former Barwick site, Coombe Valley, Dover	the former Barwick Children's Equipped		
15/11/2018	DOV/13/00261  Land at the former Barwick site, Coombe Valley, Dover	SPA contribution	1,077	
09/04/2018	DOV/12/00460 Hammill Brickworks	Open Space	9,686	
10/09/2018	DOV/12/00460 Hammill Brickworks	Affordable Housing	128,457	
05/04/2018	DOV/14/00842 Land at Salvatori, Preston	Outdoor Sports contribution	16,850	
31/12/2018	DOV/14/00842 Land at Salvatori, Preston	Outdoor Sports contribution	17,200	
13/03/2019	Station Road, Walmer	SPA contribution	11,647	
26/07/2018	DOV/15/00327  Dola Avenue, Deal	Outdoor Sports contribution	6,009	
05/12/2018	DOV/15/00327  Dola Avenue, Deal	Affordable Housing	19,500	

Date	Development	Category	Amount (£)	
29/08/2018	DOV/15/01225 Land adjoining Mill Field, Ash	Open Space	6,358	
10/01/2019	DOV/16/00136  Land at Singledge Lane, Whitfield	Offsite contribution	25,806	
10/01/2019	DOV/16/00136  Land at Singledge Lane, Whitfield	SAC contribution	9,060	
21/12/2018	DOV/16/00017  Land at the former Barracks Site, Trafalgar Drive, Walmer	SPA contribution	1,919	
23/11/2018	DOV/18/00777  Former William Muge House & Snelgrove House, Dover	Open Space	10,022	
23/112018	DOV/18/00777  Former William Muge House & Snelgrove House, Dover	SPA contribution	2,132	
25/01/2019	DOV/16/00046  Land north of the river Stour	SPA contribution	13,092	
		Total	971,612	

6.9 New legislation that came into affect from the 01/09/2019 (The Community Infrastructure Levy (Amendment) 2019 will require the Council to publish an 'Infrastructure Funding Statement' annually. The first statement will be required to be published with effect from the 31st December 2020. Requirements under this legislation will change the way the Council reports S106 financial matters in the AMR.

# Duty to Co-operate

#### 7 Duty to Co-operate

- **7.1** The duty to co-operate was introduced in the Localism Act 2011 and places a legal duty on LPAs to engage constructively, actively and on an on-going basis to maximise the effectiveness of local plan preparation relating to strategic cross-boundary matters.
- **7.2** Paragraph 20 of the NPPF (2019) identifies the following as strategic issues requiring cooperation:
- housing (including affordable housing), employment, retail, leisure and other commercial development;
- infrastructure for transport, telecommunications, security, waste management, water supply, wastewater, flood risk and coastal change management, and the provision of minerals and energy (including heat);
- community facilities (such as health, education and cultural infrastructure); and
- conservation and enhancement of the natural, built and historic environment, including landscapes and green infrastructure, and planning measures to address climate change mitigation and adaption.

#### 7.3 Memorandum of Understanding

**7.4** In February 2016, the Council adopted a Memorandum of Understanding (MOU) in respect of the duty to cooperate between the East Kent Regeneration Board members. This document can be downloaded via this <u>link</u>.

#### Statements of Common Ground

- 7.5 Paragraph 27 of the revised National Planning Policy Framework (2019) sets out the requirement for the preparation of Statements of Common Ground (SOCG) as part of the plan-making process. A SOCG is a written statement comprising factual information regarding cross-boundary impacts of a Development Plan's proposals and any necessary mitigation. As part of the preparation of the new District Local Plan, the Council will be required to prepare SOCGs with relevant stakeholders (e.g. neighbouring local planning authorities) to demonstrate the undertaking of effective and on-going co-operation.
- **7.6** As part of its Core Strategy Review, Folkestone and Hythe District Council is currently progressing a SOCG with its neighbouring East Kent Authorities (including DDC) setting out the cross-boundary strategic impacts of its proposals for growth, including a new garden settlement at Otterpool Park.

#### The Duty to Co-operate in Practice

7.7 The Council has continued to co-operate with other LPAs in Kent and key stakeholders in planning for the District's future. This has involved a number of bimonthly meetings over the monitoring period which are shown in the table 7.1.

Table 7.1

Date	Meeting	Attendees	Relevant Local Plan Documents	Key Outcomes
02/04/2018	East Kent DTC Meeting	ABC, CCC, DDC, FHDC & TDC	Core Strategy, Land Allocations Local Plan & Local Plan Review	Regular duty to co-operate meeting. Information shared about progress of local plans and discussion on key planning matters.
02/05/2018	East Kent DTC Meeting	ABC, CCC, DDC, FHDC & TDC	Core Strategy, Land Allocations Local Plan & Local Plan Review	Regular duty to co-operate meeting. Information shared about progress of local plans and discussion on key planning matters.
27/06/2018	Draft South East Marine Plan	DDC Officers, Marine Management Organisation	Draft South East Marine Plan	Information shared about progress of the Draft South East Marine Plan and timetable of stakeholder engagement
04/07/2018	East Kent DTC Meeting	ABC, CCC, DDC, FHDC & TDC	Core Strategy, Land Allocations Local Plan & Local Plan Review	Regular duty to co-operate meeting. Information shared about progress of local plans and discussion on key planning matters.
17/07/2018	Local Stakeholders, Town/Parish Council Local Plan Workshops	Over 50 key stakeholders and Duty to Co-operate partners	Draft Local Plan	This was the first of a number of workshops held with key stakeholders over the summer 2018. The purpose of these workshops was to inform the vision and objectives of the new local plan. Full details of this meeting, including attendee list, can be found on Dover District Council's website.
07/08/2018	Meeting with Ash Parish Council	DDC officers, Ash Neighbourhood Plan Steering Group	Emerging Ash Neighbourhood Plan	Regular update meeting
16/08/2018	Meeting Canterbury and Coastal CCG	DDC Officers, Canterbury and Coastal CCG	Draft Local Plan, Infrastructure Delivery Plan	Meeting to discuss S106 matters and opportunities
05/09/2018	East Kent DTC Meeting	ABC, CCC, DDC, FHDC & TDC	Core Strategy, Land Allocations Local Plan & Local Plan Review	Regular duty to co-operate meeting. Information shared about progress of local plans and discussion on key planning matters.
06/09/2018	Meeting with Dover Town Council	DDC Officer, Dover Town Neighbourhood Plan Steering Group	Emerging Dover Town Neighbourhood Plan	Meeting to discuss the designation of the Dover Town Neighbourhood Area.
12/10/2018	Dover District Council Local Plan Student Workshop	Student representatives from Astor College; Dover, College; Dover Grammar School for Boys; Dover Grammar School for Girls and Sandwich Technology College	Draft Local Plan	The purpose of this workshop was to further inform the vision and objectives of the new local plan. Full detail of this meeting can be found on Dover District Council's website.
12/10/2018	Development Management Workshop	DDC offices, 18 external attendees including DTC partners, local agents, housebuilders and developers	Draft Local Plan	The purpose of this workshop was to give representatives an opportunity to review and discuss the existing local plan policies and suggest additional policies.

Date	Meeting	Attendees	Relevant Local Plan Documents	Key Outcomes
				Full details of this meeting, including attendee list, can be found on Dover District Council's website.
18/10/2018	Meeting with Dover Town Council	DDC Officer, Dover Town Neighbourhood Plan Steering Group	Emerging Dover Town Neighbourhood Plan	Regular update meeting
29/11/2018	Dover Town Neighbourhood Plan Launch event	DDC officer, Dover Town Neighbourhood Plan Steering Group, members of local community	Emerging Dover Town Neighbourhood Plan	Initial engagement event to launch Dover Town Neighbourhood Plan
20/12/2018	Meeting with Ash Parish Council	DDC officers, Ash Neighbourhood Plan Steering Group	Emerging Ash Neighbourhood Plan	Regular update meeting
15/01/2019	Meeting with Ash Parish Council	DDC officers, Ash Neighbourhood Plan Steering Group	Emerging Ash Neighbourhood Plan	Regular update meeting
06/02/2019	Meeting with Dover Town Council	DDC Officer, Dover Town Neighbourhood Plan Steering Group	Emerging Dover Town Neighbourhood Plan	Regular update meeting
11/03/2019	East Kent DTC Meeting	ABC, CCC, DDC, FHDC & TDC	Core Strategy, Land Allocations Local Plan & Local Plan Review	Regular duty to co-operate meeting. Information shared about progress of local plans and discussion on key planning matters.

#### **Community Consultation**

- 7.8 The NPPF (2019) emphasises the need to involve all sections of the community in plan-making. The Council also has a legal duty to consult residents and businesses when appropriate and legislation prescribes who must be consulted at different stages of document preparation.
- 7.9 The Dover District Statement of Community Involvement (SCI) is the means by which the Council aims to facilitate this. The Council's SCI identifies who the Council will consult and how they will be consulted as part of the plan making process to ensure plans are as easy to access and understand as possible. This document was updated in September 2018 to reflect the additional requirements introduced by the Neighbourhood Planning Act 2017 (the amended version has been adopted by the Council although this is outside of the monitoring period).
- **7.10** The Council has held the following consultations on key planning documents during the monitoring period:

Table 7.2

Consultation	Date	Responses Received
SA Scoping Report	1 <sup>st</sup> Mar – 5 <sup>th</sup> Apr 2018	8

**7.11** Further information on partnership working can be found in the Council's State of the District Report (2017) which can be downloaded via this <u>link</u>.

# Neighbourhood Planning

## eight Neighbourhood Planning

#### 8 Neighbourhood Planning

- **8.1** The Localism Act 2011 enables local communities to produce Neighbourhood Plans to support development in their area. Upon adoption by the Council, such plans will hold the same weight as other Development Plan documents for the district. The Local Authority has a duty to support groups with the preparation of their Neighbourhood Plans and officers will continue to support parishes with the Neighbourhood Planning process.
- **8.2** The first stage in producing a Neighbourhood Plan is to designate a Neighbourhood Area. As it stands, there are currently 6 parish/town councils in the district with Neighbourhood Area designations who are at different stages of the planning process as set out in table 8.1:

Table 8.1

Neighbourhood Area	Progress
Ash	Neighbourhood Area designated - the Parish Council is currently in the process of preparing a Neighbourhood Plan for the area. The Council has been assisting the local community in creating the evidence base to help inform the Neighbourhood Plan, as they work toward consultation stage (Regulation 14).
Dover Town Council	Neighbourhood Area designated – the Town Council is currently in the very early stages of neighbourhood plan preparation.
Sandwich	Neighbourhood Area designated - the preparation of a neighbourhood plan has not yet commenced and therefore this settlement will be considered as part of the Local Plan Review.
Shepherdswell	The Parish Council has taken the decision not to proceed with preparing a Neighbourhood Plan.
St Margarets-at-Cliffe	Neighbourhood Area designated - the preparation of a neighbourhood plan has not yet commenced and therefore this settlement will be considered as part of the Local Plan Review.
Worth	Worth Neighbourhood Plan was adopted in January 2015 and forms part of the adopted Development Plan. To date, there has been no indication of the intention to review the policies in this plan and therefore this settlement will be considered as part of the Local Plan Review.

#### 54

## Conclusion

## nine Conclusion

#### 9 Conclusion

- **9.1** The Dover District Core Strategy was adopted in 2010, and covers the period from 2006 to 2026, therefore the Council is now over halfway through the adopted Plan period.
- **9.2** With regard to the outcomes of this monitoring period (2018/19) each preceding chapter has set out the key objectives of the Core Strategy and considered whether the objective has been met. The executive summary outlines the key headlines for the monitoring period.
- **9.3** Overall, the AMR demonstrates that whilst progress has been made in some areas against the objectives of the Core Strategy such as those regarding the environment and skills attainment, the Council has not achieved as much in relation to demographic and housing mix objectives.
- **9.4** Accordingly, the Council is to produce a new NPPF compliant District Local Plan. The new District Local Plan will cover the period up to 2040 and once adopted, will replace the existing adopted Development Plan Documents. This will be in line with the Local Plan timetable as set out within the LDS which is currently being amended.

## **Appendix 1 Monitoring Indicators**

Objective	Measurement	Base Figure	Latest Data	2016 Target	2026 Target	Comments
1 - Population and labour supply growth	Total Population	104,800 (2007)	117,000 (1)		111,500	Core Strategy 2026 target already exceeded in 2016
	Working age population (16-64)	73,800 (2001)	69,300 <sup>(2)</sup>		72,100	
2 - Transformation of Dover town	Retention of shopping spend	Comparison 45%	Convenience 73.6% (4)		25%	The percentage of convenience shopping retention rates in the district have gone down by 2.7%. The since the since the Retail Study Update in 2012.  Similarly the percentage of Comparison shopping

Table 1.1 Core Strategy Monitoring Indicators

Objective	Measurement	Base Figure	Latest Data	2016 Target	2026 Target	Comments
						retention has gone by 6.5%
3 - Improved housing range	Local Authority housing stock	4,646 (HSSA 2008)	4,310 <sup>(7)</sup>			
and choice (6)	Total housing stock	48,340 (HSSA 2008)	54,514 (8)		59,500	
	Registered Social Landlord Stock	2,101 (HSSA 2008)	2,660 (9)		5,350	
	Rank in Kent by new Residential build rates	12th (2006)	7th(10)		7th	No new data available
4 - Progress with Middle/North Deal investigation	Completion of Investigation and Preparation of Area Action Plan		Work is currently underway to prepare a Deal Transportation Study as part of the Council's work on the Local Plan review.	Land Allocations Docuadopted and implemen started. Work undertaken with landowner.	Land Allocations Document adopted and implementation started. Work undertaken with landowner.	An Area Action Plan is no longer required. Development to come forward via the normal planning
5 - Economic performance	Total employment in the district	47,700 (2006)	43,000 <sup>(11)</sup>		54,200	(12)
	Increase in economic activity rate	77%	81.2% <sup>(13)</sup>	82%		

Objective	Measurement	Base Figure	Latest Data	2016 Target	2026 Target	Comments
	Increase the business stock	35 businesses per 1,000 population	29.10 businesses per 1,000 population <sup>(14)</sup>	50 businesses per 1,000 pop		
6 -Social disadvantage	Have no areas within 20% of most deprived in England	6 areas in 20% most deprived (2007) - National Rank of 153 out of 354 Councils	12 lower layer super output areas (out of 67 LSOAs in the District) in the most deprived 20% nationally (15)	6 areas in 20% most deprived	0 areas in 20% most deprived	
	District's national ranking	142 (out of 326 at 2007)	113 (out of 317)			
	District's ranking in Kent	5 (out of 12 at 2007)	4 (out of 12)			
7 - Improve residents' skills levels towards the County average	Percentage of working age residents with no qualifications	15.1% (2006)	7 % in 2018 33% over the regional average (16)		25% over the regional average	
	Percentage of working age residents with NVQ level 4 or higher	15.4% (2006)	36.5 % in 2018 15.38% less than the regional average (17)		25% less than regional average	
8 - Improve ease of travel and encourage walking, cycling and use of public transport	HS1 train service in operation	No HS1 service at 2006	Service in operation from Dover Priory Railway Station (Dec 2009). HS1 extended to Deal, Sandwich and Martin Mill.			

Objective	Measurement	Base Figure	Latest Data	2016 Target	2026 Target	Comments
	Western Docks T2 in operation	Preparatory Stage	Dover Harbour Board has begun to implement its consent under a Harbour Revision Order for new facilities at the Western Docks through its Western Docks Revival project.		Operational	
	Increase sustainable commuting	Rail - 2%, Bus - 4%, Cycle - 3%, Foot - 12% (2001 Census)	Rail - 2.3%, Bus - 2.3%, Cycle - 1.3%, Foot - 7.7%(18)		2% increase in all modes	
9 - Improve green infrastructure network	Improve condition Expand network	See Figure 2.4 of the Core Strategy	The Green Infrastructure Strategy and Action Plan is currently being updated.		Implement proposals as shown on Figure 3.7 of the Core Strategy	
10 - Make better use of historic assets	Number of visitors to Dover Castle	280,000	365,462 <sup>(19)</sup>			
11 - More efficient use of natural	Average domestic water consumption	160 litres per person per day	150 litres per day <sup>(20)</sup>		120 litres per person per day	
80000000000000000000000000000000000000	Average domestic electricity consumption	4,164 kWh per person	3,844 kWh per person <sup>(21)</sup>			

Objective	Measurement	Base Figure	Latest Data	2016 Target	2026 Target	Comments
	Average domestic gas consumption	16,615 kWh per person	12,234 kWh per person (22)			
12 - Infrastructure provision	Provision of infrastructure identified in table 3.3 of the Core Strategy	Progress report given in Chapter 10.	en in Chapter 10.		All identified infrastructure delivered	
Key:						
Green = On track	×					
Amber = Work ongoing	ongoing					
Red = Area of c	Red = Area of concern to be closely monitored	ored				

ONS Mid Year Population Estimates 2018 ONS MId Year Population Estimates 2018

RNAS KCC 2007

Retail Study, 2017

Retail Study, 2017

These indicators will be updated once the HFRA figures are published

HFR, DCLG

HFR DCLG 2018 HFR DCLG 2016

Housing Flow Reconciliation Form 2016/17

-. 9 6. 4. 7. 9. 7. 8. 9. 6. 4. 5.

NOMIS 18
The total job figure is taken from the BRES survey. This is a sample survey done at national level which produces job estimates. The quality of the estimates deteriorates as the geographies

NOMIS Labour Market statistics Apr 18-Mar 19 NOMIS Labour Market Statistics 2018

English IMD 2019.

Nomis Labour Market Statistics Jan 18-Dec 18 Nomis Labour Market Statistics Jan 18-Dec 18

Association of Leading Visitor Attractions, 2018

# Appendix 2 Housing Information Audit 2018/19

age 1 of 13

					_	_		_		_		_	_		_	_	_			_,			_					_		_	_					_		_,		_		_,				_		_		_	_	_			_,										_	
Units phased syond 2032/33		0	0	0	0	0		0	٥		0		0	0			0		0	٥	-	0	0	•	0		0	0		0	0	•	0	0		0	0	0	0			0	0	0	0	0	0	0 0		0	0	0	0		٥	٥		0	0	0	0	0		0		
Phasing 2032/33		t	İ	H	Ħ	Ì	t		1	T	İ		T	T								İ			t		Ī	İ					İ			İ	Ī	Ī			t			İ		t	H	Ť	l	Ì			T		Ì	٦		Ť	t		t	t	T	t	T	Ì
Phasing 2031/32		T	İ			Ì	t			T	İ		T												İ			İ	Ì				l			İ	İ	Ì			İ					T		Ì		Ì					Ì			Ť	t		t	t	T	t	T	İ
Phash g 2030/31		t	İ			Ì	t			t	İ		1												İ			İ	t				l			t	t	Ť			t			l		t		Ì		Ì					Ì	_		Ť	t		t	t	Ħ	t	T	
Phasing 2029/30		t	İ	П		t	t			t	l		1	l		Ì						Ì			t			t	t				l			İ	İ	1			t			İ		t		Ì		Ì			t	l	Ì			Ť	İ		t	İ	Ť	t	t	
Phasing 2028/29		t	Ī	H		Ì	İ			t	ĺ		Ì	İ								i			Ī			Ī								Ì					İ					İ		Ì		Ì		Ì	t		Ì			Ť	Ī		t	Ī	T	Ť	T	Ì
Phasing 2027/28		Ì	Ī			Ī	İ			Ì			Ì	İ											Ī			Ī								Ì					İ					İ		Ì		l			Ì					Ī	Ī		İ	Ī	ī	Ť	Ī	1
Phasing 2026/27																																																																		
Phasing 2025/26																																																																I	I	
Phasing 2024/25																																					L																				L						Ц		L	
Phasing 2023/24		L		Ц	Ц	$\downarrow$						L	$\downarrow$		L					]		L	Ц		L						Ц			Ц		ļ	L	1						L		1	Ц	1	L	1							L	1	L		$\downarrow$	L	$\downarrow$	$\downarrow$	ļ	
Phasing 2022/23		L	L	Ц	Ц	1	1			1	L	L	1		L					_		L	IJ		L			1	-	3	S			3		1	L	1			1			L		$\downarrow$	Ц	1		1		-	95		1		L	ļ	L		1	L	Ц	1	ļ	
Phasing         Phasing <t< th=""><th></th><th>-</th><th>-</th><th>Ц</th><th>Ц</th><th>1</th><th>1</th><th></th><th>4</th><th>1</th><th>L</th><th></th><th>1</th><th>-</th><th></th><th></th><th></th><th></th><th></th><th>_</th><th></th><th>L</th><th>3</th><th></th><th>-</th><th></th><th>1</th><th>2</th><th>1</th><th>1</th><th>4</th><th></th><th>L</th><th>4</th><th>_</th><th>1</th><th>L</th><th>1</th><th></th><th></th><th>1</th><th></th><th></th><th>2</th><th></th><th>-</th><th>Ц</th><th>-</th><th></th><th></th><th></th><th>1</th><th>1</th><th>L</th><th>1</th><th>2</th><th>L</th><th>+</th><th>6</th><th>9</th><th>7 9</th><th>-</th><th>0.1</th><th>90 0</th><th>1</th><th></th></t<>		-	-	Ц	Ц	1	1		4	1	L		1	-						_		L	3		-		1	2	1	1	4		L	4	_	1	L	1			1			2		-	Ц	-				1	1	L	1	2	L	+	6	9	7 9	-	0.1	90 0	1	
Phasin 2020/2		-	1	1	Ц	,	1		1	-	1	L		-	L	-	**			1	4	1	7				1	7	7			_				,	2				1	2		L	1		1	,			1		-	L			Ļ,	er e			1		$\downarrow$	1	ļ	
Phasing 2019/20		1	-	1	0		1	0	1	-	_	L		-	L		47			1	4	1	7				1	0 0		4	0	_	10	0		1	0	0	0		1	0		0	1	0 -	0	0 -	L	0	1	0	000		0	0	L	0 -		4	0 0		0	000		
Units under construction																																																																		
Units not started	,		0	٥	1	0	*	0	٥	- 0	0	ŀ	00			-	0	,	1	٥	-	٥	3	,	-		0	4	7	0	6		-	7	-	0	2	7	н	,	t	2	٥	2	0		1			4	٥	0,	9, -		-	7		A 0	0	0	7 9	-	0. 4	n R		+
remaining (extant)		-	1	1	1		2	0	-		1			-			4	,		1	4	1	10	0	+		1	4		4	6	,	-	7		1	2	1	-	,		2	6	2	1		1	1		4	1	0 0	20 -		-	2			6	4	2 4	1	6	2 0		
Lost re remaining	·	0	0	0	0	0	1	1	0	0	0		0 -	0		-	0	•		٥	٠	0	0	-	0		0	0 1	*	0	0		0	0		5 0	0	0	٥	•	1	0	٥	0	0	0	0	0 0		0	0	-	0 -		0	0		5 0	0	0	0	0	00	5 0	, 0	
Gain remaining re	1		1	1	1	-	*)	1	1	-	1	ŀ	- 0	-	ŀ	-	49		1	1	4	1	10	,	-		1	9	7	4	6		7 7	7		1	2	1		,	t	2		2	1	-	1	2		4	1	-	9 0	l	1	2	,	4 4	• 6	9	7 9	1	0. 4	2 5	-	
PDL (Y/N)	-		z	Z		2 1			Z	. 2	z	L	,		L	z	>	_			_		,	,	Ļ					z	,	_					Ļ	,	z		t	Z	_	z		2 2		2 2		İ	Z		2 >	L	z	- 2	_	2 2	ļ	,	2		بح	_		
Northing	130,381	151019	158023	138549	161 102	156602	133838	138779	146039	148256	147820		145997	157522		144807	148375	030335	1307061	154933	144.495	141588	144412	157871	149501		162833	141260	147494	157 104	141329	***	148667	141311		141501	141588	142 284	160291		1339/1	144834	141249	152818	140629	155 708	141845	151899		156612	148518	144571	141109		156657	155 951	146.330	146230	141138	141555	15/136	141934	141575	142519	151435	
Easting	812369	637420	629462	624954	050579	626911	7 70670	697979	633374	635718	626271		635919	624400		875059	637791	0.0000.0	656970	630931	032929	631730	\$85879	9747469	636584		629529	926929	7 53769	624573	631024	0.000	630867	631271		623472	631730	631132	629171	*******	11//79	627814	5 6502.9	624892	631450	631789	631445	636408	-	627933	637739	636687	610019		627843	627687	100017	633882	632054	271729	639729	631366	632789	630863	637674	
Post Code	715.650	CT14 75Q	T3 28P	T18 7LW	T3 1E8	T3 11N	113 020	CT18 7HY	T15 SJF	T14 8HW	T15 7U		CT15 6EZ	T3 1AB		I TO SHP	CT14 8EU	030 113	7730 671	CT13 OHE	T15 60H	T17 9AA		CT2 1811	T14 7PQ		CT3 1HS	T15 70P	117.016	CT3 1LX	T17.9TT	0110	CT15 SHZ			CT15.4LL	T17.94A	T17 05P	CT3 2DN	0.17 0.00	CISTO	CT16 3DJ	dNo 2112	T3 3H5	117.911	CT14 08X	T16 1EB	T14 9PJ		CT3 11.E	CT14 8AZ	T15 6DR	T17 988		T3 11.H	CT3 11.D	913 314	CT15 5JB	CT17 98W	T16 1PW	T14 OHF	T16 1EB	T16 1LU	T17 0fQ	T14 7EA	
	d, St. Margaret's-at-Cliffe, Dover, CT15 6ER	Road East, Walmer, CT14 750	Avenue, Ash, CT3 28P	ene	ston, CT3.188	apte	t Parm, Hammill, Woodnestoorough, CT13 UES Bingslow, White Cliffs Caravan Park, New Dover Boad		Street East Langdon, CT15 SJF	ni, samey Rodd, Deat, C114 /81	il Lane, Shepherdswell	gwood Cottage, Collingwood Road, St. Margaret's-	20121	Wingham, CT3 1AB	hers Court Road, Whitfield, CT16 3HP	antho The Manor House I loner Street	control to the month of the control	nill Road, Woodnesborough CT13 0EQ	d to rear of Hillside, High Street, Eastry,		nd including 4 & 5, The Droveway, 5t.	7.9AA	galow, London Road, Temple Ewell	Jid Fairground, High Street, Wingham, CT3	Road, Walmer, CT14 7PQ	ormer All Saints Church, Church Lane, West		rugham, CT15 7DP	Close, bower, Cl17 UIP	land adjacent to Sessions House, Staple Road, Wingham, CT3 1LX	els ea Road, Dover, CT17 9TT	, Cherry Lane, Great Mongeham, CT15 0HG	20/09/2016 land at The Outrigger, Chapel lane, Ashley, Sutton, CT15 SHZ			e, Pinners Hill, Nonington, Dover, CT15 4LL	7.94A	Road, Dover, CT17 OSP	, upper laddstanerami, upper laddstane,	Barns die Road, Barnsde, Staple, CT3 1LD	Valley farm London Road Temple Farell		Road, Vale View Road, Dover, CT17 9NP	rt Hill, Nonington, CT3 3H5	H New Road, Dover, CT17 9TJ	Worth, CT14 0BX	6 1 E B	F14 9P)	amsole Road, Barnsole, Staple, CT3 11E		Site Adjoining The Cottage, St Monicas Road, Kingsdown, CT14 8AZ CT	ad, St Margaret's Bay, CT15 6DR	ocishard Hill, Wingham	den Centre & Nursery, Lower Road, Staple,		, Barrs ole Road, Barrsole, Staple, CT3 1LD	Farm, Solton Lane, East Langdon, CT155JB	6.18D	rescent, Dover, CT17 98 W	CT161PW	e Cast Parm, Staple No ad	The second secon	Cliff, Dover	don Road, Dover	al	
APPLICATION Appn Is this a Decision Site Address/Location Post Cod number Status "windfall" date	or Any 2015 Steat Undley, Station Road, St. Margaret's-	08/10/2015 Steadacent to 3 Herschell	19/10/2015 Old Tractor Shed, Langdon,	20/10/2015 9Clarence Road, Capelle Fi	13/11/2015 Woodville, The Street, Pres	20/11/2015 Orchard Lea, The Street, St	04/12/2015 Denne Court Farm, Hamm.	05/01/2016 Capel le-Ferne	06/01/2016 Steat Eastside Farm, The 1	20/01/2016 Box Tree Cottage. Hangman	27/01/2016 Land at Up ton House, 4 Mil.	Anchorage & Collingwood o	19/02/2016 at-Cliffe, CT15 6EZ	24/02/ 2016 Coach House, High Street, V	Land to the rear of 20. Arch	U1/US/ 2016 Former Carnade São Bellano	04/03/2016 Kingsdown, CT14 8EU	The Old Farmhouse, Hammill Road, Woodnesborough CT13 0EQ	Arrost zozo Former Bakery Site and lan-	24/03/2016 CT13 OHE	O1/04/2016 Marcaget's Bay (T15 60H	01/04/2016 4 Priory Street, Dover, CT17	27/05/2016 Land at 191 and Forge Bung	27/05/2016/1811	27/05/2016 Land Adjoining 458 Dover B	The Wilderness and The Fo.	22/06/2016 Stourmouth, CT3 1HS	29/06/ 2016 Poulton Farm, Poulton, Ho	U6/U// 2016 Charles Lister Court, Lister	07/07/2016 Land adjacent to Sessions H	26/08/2016 Ambulance Depot, Winch e.	Land Adjacent to Mundels,	20/09/2016 Land at The Outrieger, Chec	23/09/ 2016 1 Malvern Road, Dower		12/10/2016 Steat The Old Court Hous, 04/11/2016 to Carle Steam Douge CTS	08/11/2016 4 Priory Street, Dover, CT17	08/11/2016 67 and rear of 66, London i	22/11/2016 Ash, CT3 2DN	Steat Summerfield Farm, E.	April 2010 Agricultural Buildings Sun V	25/11/2016 CT16 3DJ	Sterear of 162 Folkestone Road, Vale Wew Road, Dover, CT17 9NP	14/12/2016 Bams at Highleas, Old Cour	15/12/2016 Land at North End, Channe.	22/12/2016 24 West-cut Lane Gumbe	22/12/2016 45 Hgh Street, Dover, CT16	17/01/2017 Pa Hayward Close, Deal, C1	Land one of the Row. Bam sole Road. Barrade. CT3 11E	20/01/2017	27/01/2017 Ste Adjoining The Cottage,	03/02/2017 Southgate, 17 Granville Ro.	07/02/2017 180 Clarendon Street Dove	Potting Shed, Layham Gard	06/03/2017 CT3 1JH	06/03/2017 Barn at Summerfield Farm, Barns die Road, Barnsdie, Staple, CT3 1LD CT3	Call House, Sollon Manor F	10/03/2017 10/03/2017 9 Biasio Street Dozer CT16	17/03/2017 Protes House, Waterloo Co.	24/03/2017 22-24 Castle Street, Dover,	31/07/ 2017 Outbuildings at Dambridge 19/05/2017 Geest Mongelpan Farm, Chr.	05/05/2017 93 Hgh Street, Dover	06/04/2017 Beliros e Ho tel 18-19, East c	21/711/2017 Ryder House, 115-116 Lon. 21/79/2017 Wolverton Court. Alkham V	24/11/2017 Za York Road, Walmer, Dea	
Is this a "windfall"	,		_	,	,	2 :		>	,	. 2	z		>	,			Z	,		_	,	,	,	,	Ļ		>			>	_		- >-	,			Ļ	>	>	,		>	,	Ļ	٨	,	_	> >		,	>	> >			>	>	L,	> 2		٨	Z		> 1	>		
Appn	30	23	×	on	NS	3	Q	n	×	8 3	3		3 5	3 3		g	2		g	20	5	20	30	3	NS		2)	8	g	2	NS	5	33	NS		33 31	NS	SS	SN SN		Q	NS	9	NS	3	8	NS	8	3	8	2n	NS S	2 %		NS	NS		8 3	NS SN	3	2 %	2 52	SNS	8 8	2 12	
PLICATION	692.00	16900/	/00871	00113	09100	66800/	/00330	96600	/00449	15/00/20	00038		700701	15/00986		/00198	14/00059	Occiopar	0.01239	16/00042	,,,,,,,,,,,,,,,,,,,,,,,,,,,,,,,,,,,,,,,	16/00152	00123	100136	16/00361		16/00055	/00189	07700/	15/01221	00120	P. Company	15/00936	01073		16/00507	00736	/00740	16/01154	0.0000000	/mmse	16/01080	101182	V01224	/01243	700404	01159	16/01271		16/000470	16/01256	701285	00000		17/00099	17/00104	24.132	/01427 Vennes	01206				17/00123			
A Pur	187	151	15,	15,	15,	15,	1	15,	15,	1 3	15		15,	15 F	L	í.	14,	1	ď.	16,	16/	16	15,	16.	16	L	16	e e	g F	15,	12,	3	al St	15,	- 1	16,	16,	16,	16,		or I	16,	150	16	15,	18,	16	16,	1	16,	16,	16,	15 JX	1_	177	17,	1 /9%	417	16,	17,	12	12	177	11 11	16	J

000000	0 0000	0 0	00000	0000	0000	0000	۰	000	00	00	000	000		00	00	00	00	00	0 0	00	00	00	00	000	000	0	٥	٥	0 0	00
Units phased						Ш		$\parallel$	$\parallel$	Щ	$\parallel$	Щ	$\parallel$	Щ	$\coprod$	$\prod$	$\coprod$	$\parallel$	H	1				$\parallel$	$\prod_{i=1}^{n}$	$\parallel$	4	$\downarrow$	$\parallel$	$\downarrow$
72 203213 203213		4						$\parallel$	H		$\parallel$		$^{\parallel}$	Н	+	$\mathbb{H}$	$\mathbb{H}$	$\parallel$	+	+				H	H	$\mathbb{H}$	-	4		+
7 2031/32 2031/32			Ш	Ш	Ш	+		$\parallel$	H		$\parallel$		$\parallel$		$\parallel$	$\coprod$	$\mathbb{H}$	$\parallel$	1	+				H	H	$\coprod$			$\parallel$	4
Phash g 2010/31					Ш	Ш		4			$\parallel$		$\parallel$	Н	$\perp$	$\coprod$	$\parallel$		ļ	1				$\prod$		H			Щ	4
2029/30 2029/30					Ш	$+\!\!\!+\!\!\!\!+$		#	H	Н	$\parallel$		$\parallel$	H	$\frac{1}{1}$	$\parallel$	$\parallel$	$\blacksquare$	1	+				H	H	H		_	$\parallel$	+
738 2028/29		+	Ш	Ш	Ш	+	H	$^{+}$	H		$^{\parallel}$		$^{+}$	+	+	H	$\blacksquare$	$\blacksquare$	+	+		H		H		$\blacksquare$	-		$\parallel$	+
VIT 2027/28		+	Ш		Ш	+H		$^{+}$	H		$^{+}$		$^{+}$	Н	+	$^{\rm H}$	+	+	+	+				H	H	H			$\mathbb{H}$	+
2025/26 2026/27		+	Ш	Ш	Ш	+		$^{+}$	H	Н	$^{\rm H}$	Н	$^{\rm H}$	Н	+	H	+	$\parallel$	+	+		H		H	H	H	-		H	+
2034/25 2024					+++	₩		$^{+}$	H		$\parallel$		H	H	Ħ	H	H	$\mathbf{H}$	Ŧ	+		H		H		H	-		$^{\rm H}$	+
2023/34 20,		++		+++	HH	₩	$\forall$	#	$\dagger$	Н	$\dagger$	H	$\dagger$	H	$\dagger$	$\parallel$	H	$\dagger$	H	$^{+}$	$\parallel$	$\dagger$		$\dagger$	$\forall$	$\dagger$	$\dashv$	+	$\parallel$	+
2022/23 20		++				$\mathbb{H}$	H	$\dagger \dagger$	2	Н	$\dagger$	$\parallel \parallel$	$\dagger$	H	$\dagger$	$\dagger$	$\dagger$	$\dagger$	t	t	H	$\dagger$	H	$\dagger$	$\dag$	$\dagger$	1			$\dagger$
2021/22 2					$\parallel \parallel$	$\dagger\dagger$		$\dagger \dagger$	4	H	$\dagger$	$\parallel$	Ħ	$\parallel \parallel$	Ħ	Ħ	4	$\parallel$	t	†	H	H	H	Ħ	Ħ	-	1	1	Ħ	†
2030/21 1 1 1		3 5	n n	4 66		E 80 E 0	3	2 5	7		m m -	7 7	810	4	7 7	-	-	1	1	m	2	1	-	1	5 .	1	1		Ħ	2 1
2019/20 2019/20 2	17				7 7	$\parallel \parallel$		+	-	1 1	00	H.	$\dagger$	1	$\dagger$	$\dagger$	$\dagger$	2	t	2	1	2	2	-	Ħ	H	7		2	$\dagger$
Construction 3	0 0040	0 11 11	001100	00000	0 11 10	000	0	a 0 0	0 1	1	0 80 0	00.	100	0 11	00	10	00	0 2	00	0 0	00	00	2	1	000	0	0	0	2	2 0
1 1 1 1 1 1 1 1 1 1 1 1 1 1 1 1 1 1 1		3 5		40000		F 80 F 0	3	0 ~ -	· · · ·	00	m 0 -	~ ~ .	3 8 6	40	~ ~	о <del>г</del> ,		5 =	0 11	0 m	7 7	7 7	0 -	0.	- 5	- 00	1		00	0 =
(extant) s (extant) 1 1 1 1 1 1 1 1 1 1 1 1 1 1 1 1 1 1 1		2 4 -		4	0-	0000	6	- 2 -	- 00	10	m 00 =	8 -	- 8 -	4 -	N =		- 4	7 +	0 +	0 0	2 -	- 0	2 1		2 -	- 80	-	-	2	2 -
Lost remaining 6	0 0000	0 0 1	0 - 0 0 0	00000	0000	000	0	000	00	1 0	000	000	000	00	00	00	00	00	0 0	00	00	00	00	000	100	0	٥	0	00	00
remaining ren	n nnns	2 4 2		******		E 80 E 0	3	7 5 1	100	1 1	m 00 -	211	1616	3 4	2 11	·	- 4	7 1	7 7	3 2	7 1	7 2	2		2 .	1 00	1		2	2
(VA)	2 22.5		2 . 2 . 2					2 . 2		2 5		. 2				2 2	2 2	2 2		2 -			2 .	H			2	2	2 2	2 2
151336 153366 158501 141528 141528 141528 141528	145 527 145 427 160 850 160 856 156 643	13945211	151529 149732 155197 144485 141345	153532 153532 156864 160267	160466 159720 158659 142456	159617 141457 157255		150494	146149	145305	143596	147934	145 665	141551	141731	153 328	149531	158536	151625	157970	1523661	156554	158 268	141565	157881	157581	142 369	147.768	157934	155 667
Easting 634673 633340 625863 631858 631858 631858 631816	626364 625043 625037 626904	631185	634709 632513 630674 625615 631260	637399 627234 627234	626078 629049 630045 630905	628444		624974 624974 626105	634637	627274	629135	624691	627117	632114	631581	637139	631629	628562	6358574	2 69629	628361	626733	629267	631822	624243	633177	525757	637286	629770	625700
CT14 OHF CT14 OHF CT14 ONF CT17 9A1 CT17 9A1 CT17 9A1 CT17 OK	CT15 6DR CT15 7ET CT3 1DY CT3 1DY CT3 1LN	CT17 05P CT18 7AY	CT14 0HD CT15 5DB CT13 0ED CT15 7EB CT17 9SD	CT16 1PT CT14 6QB CT18 7HA CT3 1JX CT3 2DN	CT3 1HF CT3 2DL CT17 0TB	CT3 2EE CT16 1L2 CT3 1AZ	CT15 SBU	CT14 9GF CT3 1DP	CT4 6RP CT14 0HD	CT15 7ER CT3 1HH	CT15 SAG CT17 0RQ	CT3 1D5 CT14 8DY	CT15 71Z	CT16 1PW CT16 1PU	CT16 1DP CT17 9HU	CT14 6FD	CT15 SBN	CT3 2ET	CT15 68Z	CT3 28W	CT15 SAF CT14 901	CT3 2LL CT33 ONR	CT3 28H	CT16 1DB	CT3 18U	CT13 08N	CT15 78X	CT14 8DY	CT3 28W	CT15 7P S
Selection (Control Leve, Great Monghham (Control Leve, Const Monghham (Control Leve, Fredecham (	le Road, St Mangaret's Bay Inn, Canterbury Road, Lydden CT15 7ET eet, Preston roek, Preston ple	ad, Dorver Minehouse Lane & Capel Street, Capel-le-Ferne Vinneries and April Cottage, New Street, Ash	10/08/2017   Jand Freet Lio St Markein's Northbourne Road, Great Mongebam   G11   10/09/2017   Garder Road State	et & 1.2 Rus sel Street, Doner 28 Capel Street, Capel le Ferne 19 Durlock Roud, Stape le 10 Cods tree fam Coo Street. Ash	Ingat Court Farm, Padbrook Lane, Preston OStreet, Ash Gosthall Lane, Ash (xxd, Dover	Knell Lane, Ash Dorer, C'116 112 Borore, C'116 112 Borowsh Bond Deal, CTM 015	ings at Newlands Farm, Stoneheap Road, East	Garden Mews & NW of Sydney Road, Deal The Street, Presion The Marketine Road Steinherf (well	e Management, Wootton Lane, Wootton	& 36 Canterbury Road, Lydden Ne, Preston, CT3 1HH	arm, Singledge Lane, Coldred  In PH, Lower Road, River  In Deligies Boarl, Woodnestbornush	the end of Park Lane, Park Lane, Preston Road, Kingsdown, CT14 8DY	amer ng & access at Broadfields Farm, Lydden Nover	Sover	ue, Aydiffe	dsClose, Deal finnistree, Glen Road, Kingsdown	and, Kingsdown pmestead, Homestead Lane, East Studdal	us, London Rd, Shalden Ash	eway, St Margarets Bay . Deal	ish ngs, Lower Rowling Farm, Lower Rowling	m, Singledge Lane, Whitfield burch Lane, Deal	fer Road, Preston S. 17 Foxborough Close, Woodnesborough	wStreet, Ash	eet, Dover	High Street, Wingham	reer Road, Sandwich	Catherine Cottages, Alkham Valley Road, Alkham	11/10/2017 Land (beyond) to the west of Strathfleet, Victoria Road, Kingsdown	oad, Lydden 120 New Street, Ash	
Deteilon Site Addies self.oc ation and the St. 17/12/2017 Janua del yn Micro Cottage (2) 17/12/2017 Mentre fam Nutraelees, Micro Addition of the St. 17/12/2017 Mentre fam Nutraelees, Micro Addition of the St. 17/12/2017 Banna at State fam Countre (2) 17/12/2017 Banna at St. 14/12 Menes Street (2) 17/12/2017 Banna at St. 14/12 Menes Street (2) 17/12/2017 Banna at St. 14/12 Menes of Nutrae (2) 17/12/2017 Banna at St. 14/12 Menes of Nutrae (2) 17/12/2017 Banna at St. 14/12 Menes of Nutrae (2) 17/12/2017 Banna at St. 14/12 Menes of Nutrae (2) 17/12/2017 Banna at St. 14/12 Menes of Nutrae (2) 17/12/2017 Banna at St. 14/12 Menes of Nutrae (2) 17/12/2017 Banna at St. 14/12 Menes of Nutrae (2) 17/12/2017 Banna at St. 14/12/2	and adjacent to and adjacent to 1 Luckett Cottages Luckett Cottages here Tuns, The St	and at junction o	Janton, Downs Re and adjoining Sur turgada, Warren and at 111-115 Fo	56 Golf Road The adjacent to 12 In a Staple Farr In the Apple Farr Inch Oat Upper G	gricultural Builds steat Surrise, Co tam A, Goss Hall, 27-228 London B	SMarket Square, and adjacent to 3	gricultural Buildi tuddal	Preston Garage, The and r/o Coach Ho	A Mongeham Hos	and between 34- leathers, Elmston	Sam at Guilford F. Abiin Man of Wa	rees and land at edailea, Mctoria	gricultural Builds 5 Bench Street, D	8 Castle Street, D 5 Castle Street, D	3 St Davids Aven	and to the rear or	nnistree, Glen Ro and adj to The Ho	and adj to Pegas. O Chequer Lane,	11 Rectory Road,	115 New Street, A gricultural Buildin	vews ole Farm Bar and adi to 100 Ch	Juinces, Sheerwar and between 15&	and adj to 49 Ne	O & 51 Biggin Str.	astwood Manor,	Affordge, 10 Dos	and adjoining 1 C	and (beyond) to:	and adjacent to 3	Land adjacent to T
date date 30/10/2017 11/11/2017 12/05/2017 04/04/2017 23/05/2017 12/05/2017 12/05/2017 12/05/2017 12/05/2017	16/11/2017  07/11/2017  15/08/2017  19/10/2018  27/04/2017	27/04/2017 04/07/2017 15/08/2018	10/08/2017 ( 07/09/2017 ( 08/06/2017 ( 22/06/2017 ( 09/11/2017 (	20/10/2017 20/10/2017 22/11/2017 29/09/2017 29/09/2017	29/11/2017/ 28/07/2017 8 13/07/2017 8 04/08/2017 2	07/06/2017 06/06/2017 08/09/2017 08/09/2017	26/09/2017 9	26/09/2017 04/05/2017 30/06/2017	01/11/2017	27/06/2017L 20/04/2017H	24/10/2017 E 22/03/2018 E 08/03/2018 S	23/01/20181 07/12/2017C	22/12/2017 A 06/02/2018 1	13/03/2018 2	13/12/20175	23/01/2018 L	21/12/2017	20/02/20191	21/03/2018 3	07/02/2018 i 08/03/2018 A	31/01/2018 07/12/2017 U	20/02/2018 0	02/03/2018 L	02/02/20185	27/02/2018	09/05/2017	20/03/2018	11/10/2017	17/10/2017 15/11/2017 L	31/07/2017
ndfall						Ш		Ħ	Ħ		$\parallel$	Ш	Ħ	Ш	Ħ	Ħ	Ħ	$\parallel$	Ħ	t		H		Ħ	Ħ	Ħ	1	1	Ħ	1
Appn 15ths a status "windfall"	> >>>	> Z Z			>>>		>	> >	> >	> >	> > >	> > 3	-   -	> >	> >	-  -	> >	- -	× ×	> >	> >	> >	> >	-		-	>	>		>>
ATION APPR STB1 NS STB	8 5858			88888	8 2 2 8	2 NS NS NS NS	NS S	2 2 2	NS NS	200	8 8 8	N N	8 8 8		8 8	8 8	8 8	N S	NS NS	3 8	8 NS	2 NS	N CC	188	S 20		SN	NS	33	N N
APPLICATION Inumber 17/00900 17/000034 17/00284 17/00163 17/00488 17/00318	17/01080 16/01342 17/00010 18/00610 16/00442	17/00197	17/00292 17/00267 17/00412 17/01142	17/00756 17/00815 17/00838 17/00916 17/00984	17/0025 17/00657 17/00620	17/00481 17/00272 17/00628	17/01002	17/00255	16/00032	17/01216	17/00874	17/01406	17/01328	18/00014	17/01345	17/00564	17/01109	18/01109	17/00113;	17/00602	17/01236	17/01192	17/01275	17/01098	17/01004	15/00992	16/01029	16/01101	16/01387	16/01444

3 of 13

	0	-	tot	olo	olo	o lo	olo	10	o lo	10	lol	olo	o lo	0	oli	51	0	olo	10	o	_	10	oli	o lo	10	10	0	olo	o lo	10	0	olo	10	0	-	10	lol	ol	olo	10	o	o l	olo	10	loi	0.0	0.0	0	C	2 0	2 0	5	0	olo	ol o	1	olo	10	0	olo	10	ol	olo	10	101
Units phased beyond 2032/33	Ü							, ,									,					, ,																																											
Phasing U 2032/33 bi			H		H		f				H		t			l										H	H		t					H			H		Ť				l		H			H		Ť	t	H			+				H			H	Ť	+	Ħ
Phasing 2031/32			Ħ	Ť	Ħ		Ħ	t					İ											Ī															Ì											Ì	l			Ì	T								Ť	T	
Phasing 2030/31					Ħ								t										1				I		Ì										Ì				Ī						1	Ì	Ì				Ť				I				Ť	Ť	Ħ
Phasing 2029/30			Ħ	Ì	Ħ		Ħ	Ì				Ì	İ			Ì													Ť										Ì				l							Ì	Ì			Ī	T		l						Ť	T	
Phasing 2028/29													Ī											I					Ì										Ī				Ī							Ī	Ī				Ī								Ī	Ī	Ħ
Phasing 2027/28																													ı																																		Ī	Ī	Ī
Phasing 2026/27																																																																L	
Phasing 2025/26																																																																L	
Phasing Phasing 2023/24 2023/24					Ц																																																		ļ									ļ	Ц
Phasing 2023/34					Ц		ļ			L		1						1					_				Ц	1	ļ								Ц		1						Ц			Ц		1				1	ļ	L	1	L					_	ļ	Ц
Phasing Phasing 2021/23					Ц	6													2													10							۵										3		L				ļ								_	ļ	Ц
	3	2	1	1	2		4		-	-	+		2					-,	2	,				9	-	,	,	_			2			-	en	2	9			-				2	-		-		8	-	-		-		-				+	2 -	2		- 0	4	6
Phasing 2020/21				1	Ц	-	1							1	1						_	,	8					-		-			-						ļ		,					-	-	-							ļ							+	_	Ļ	Ц
Phasing 2019/20				00	0,	10	1		0 +	- 0	0	0			1			0		0	_		8 9	5 0		0	0				0	0 +	- 0	0		0	0	0			0	0	- 0	2 2	0	- 0		0	0			0	0	- 0		2			0			0		-	
Units under construction																													ľ	ľ																															-				
Units not U	8	2	-	-	7	0	0 +	-	- 0	-	+	- ,	- 2	-	0	+		-	4	ļ	c	-	0 0	0 -	-	٢	,	۰,	1	-	2	9.	-	۰	0	2	9	6	n c	-	٠	- 0	0 +	0	-	0 .	-	-	9	1	+	0	-	0	5 -	0	ŀ	0	+	2 -	2	+	+ 0	40	6
remaining U (extant)	e	2	+		2	0		1		7	,	-	2				1	-	4	l I	,		0	20 4	-	1	ı	0	Ī	-	2	ę,		1		2 0	9	0	0 +		٢	-		2	٦	,	-	,	9			0	-	-	2 -		0	,	,	2 5	2	٢	- 0	-	e
Lost re remaining (	0	0	0	0 =	110	0	00	0	0	-	0	- 0	0	-	0	0		0 0	0	0	-	0	0	- 0	0	0	ı	-	- 0	0	0	+	0	0	0	0	0	0 !	21 0	0	1	0	0 0	0	0	0 0	0	٦	0	0	0	1	0	0 *	- 0	2	0	0	0	00	0	0	- 0	0	0
Gain remaining re	3	2	п	2 2	3	1 0		1	-	٥	-	2	- 2	2	-	t		-	4	·	,	,	е .		-	,	2	-	4 -	-	2	- 0	4 -	٠	n	8	9	0 !	4	-	2	-	1	2	٦	-	-	2	9	1	ŀ		-	1	-	2	ŀ	,	-	2 -	2	-	2 6	-	60
PDL rer	Z	٨	z	2 >				·	> >	- >-	<b>*</b>	> >	- >	*	۸.	zz		z	z	z	2	· >	> >	- >	z	z	٨	<b>*</b> >	- >-	<b>&gt;</b>	× :	> >	- >-	z	z	>	>	> 3	<b>&gt;</b>	z	>	z	> >	<b>&gt;</b>	z	> 2	. >	>	> ;	z >	- z	*	z	z >	- z	·	>	· >	٨	> 2	<b>&gt;</b>	z	> 2	: z	z
Northing			151542	150258	142331	139746	144672	151945	142439	143036	152599	300021	141853	141161	152243	140536		156277				141604		961191	138656	152277	144143	151975	147814	141446	158571	303371	144895	144383		142111	141329	142193	142086	152008	143108	152278	152868	153027	153163	151147	156847	141888	152214		144901	152007		156122	144301			152488	141368	143965	142367	158287	157392	158043	160219
Easting			35485	37323	331439	528345	335961	36120	225900	90000	37680	10000	31433	331181	68960	30129		30003				31778		20000	18193	37087	39303	32679	206168	31965	69892	* 0220	35730	X2914.7		331540	331751	31224	23,769.0	37094	330163	337024	237689	37494	837778	30160	32622	32076	37230		296963	37627		22/22	36605			336576	31335	233317	330874	05555	27337	27686	525348
Post Code	CT3 2DA	T3 20A	14 9IG 6	16 3HU 6	16 2PU 6	T15 7AB 6	15 6AR 6	T14 9PS 6	T15 78X 6	TIT ORZ 6	T14 7AA 6	T14 78W	T16 1EB 6	T17 9QD 6	T14 9UD 6	717 9UX 6		T13.000 6	13 100	T3 2NG	TIS SDF	T16 1DD 6	T16 1PT	11/95/1	T1872F 6	T14 9TP 6	T15 6EQ 6	T14 9PG 6	TISTAT	T16 1LZ 6	T3 28G 6	T18 7LQ	T15 GUJ 6	T16 3AW 6	T3 2NA	T16 1RA 6	T17.9AY 6	T17.0SS 6	11/ UPZ 6	T14 9AH 6	T17.0SA 6	T14 9TR 6	T14 6FF 6	T14 6DY 6	T14 6LE 6	T14 QUG	T13 0DB 6	T16 1SH 6	T14 9AH 6	114 SER	T15 6DP 6	T14 7ET 6	114 0DN	114 0005	T15 6EQ 6	T4 6NS	T47.00T	T14 9QJ 6	0S6 Z11	T16.38P 6	T17.0EL 6	T3 28H 6	T3 1AB 6	13.2HU 6	13 1DN 6
	treet Farm, East Street, Ash	-	C	0	2	and Dover	reet, St Margarets C	2	Mey Road, Alkham C	O THE PROPERTY OF THE PARTY OF	٥	010	310	0	Path, Deal	oining 437 Folkestone Road. C			am, Staple Road, Wingham C	0	and Borneo), Northbourne Road,		0.0		200	0	St Margarets Bay	O lo	O C C			Capelle Ferne	oad, St Magarets at Clife C	0	Farm, Ware Farm Road, Ash C	n Die u Road, Dovier	2	e, London Road, Dover	oad, Dover		0		Mr Deel		3			d, Dover	), Deal	2000	Marcanes Bay	0	cilee Road, Worth	O CO	to Student St Margaret's Bay C	ses, Denton		0	, wee,	a, Kearaney		0	fingham Contracting Contraction Co	Elli, old demonstratement, a reserve	O
Site Address/Location	14/12/2018 Agricultural Storage Building, East Street Farm, East Street, Ash	Units 1 & 2 former Cold Stores, East	Land adjacent to 75 Trinity Place, D.	58 Archers Court Road, Whitfield 38a Walmer Castle Road, Walmer	1& 2 Alphege Road, Dover	Sheriey, egenon moso, rengue ew Pough Filling Station, Folkestone Ro	Former Old Chapel Tea Shop, Sea S.	355 London Road, Deal	Fairacres & Land rear of Alkham Va	81b Cabble HII, Dover	23 Hgh Street, Deal	2 Sondes Road, Deal	49-51 High Street, Dover	72 Clarendon Place, Dover	Bowling Green Tavem, 164 Church	Land rear of 117 Manor Road & ade	Dover	Land rear of 9 Hill Drive, Eastry	Agricultural Buildings, Dambridge Fi	Sandhills Farm, Sandhills, Ash	The Piggery (Land between Overhili Fact Shuddal	59 Biggin Street, Dover	7 Castle Street, Dover	AND PORRESSORS ROSE, LOVIET Total comp. of 40 Charach I was Dead	147 New Dover Road, Capelie-Feri	Land rear of 97 London Road, Deal	Dial House, 23 St Margarets Road.	50 Mongeham Road, Deal	The Force 63 Church HI. Shechen	7 Market Square, Dover	Resthaven, Queens Road, Ash	Bracknell House, 34 Helena Road,	Old Barn House, Townsend Farm R.	Swerford, The Avenue, Temple Ews	Agricultural Buildings at Great Wan	Land to the rear of 59 and 61 Maiso.	Land at Cowgate Hil, Dover	Beacon Church and Christian Centr	43-55 & land adolming, randoopn in 104-106 High Street Deal	59 Mil Road, Deal	134 Crabble HII, Dover	113 London Road, Deal	to London Road, Dover Test & Second Boos, 96 Hoth Stree	140 West Street, Deal	173-175 Beach Street, Deal	Land at Vicarage Lane, Tilmanstone	The Firs, 114 Dover Road, Sandwid	Leyburne House, 86 Leyburne Roak	Linwood Youth Centre, 92 Mil Rose	Land adjacent to 180 London Hoad	Wincolmilee, 46 Salisbury Road, St.f.	59 Gladstone Road, Walmer	Land to the south of Stable End, Ju.	Soleys Farm House, The Street, VI	The White House, 3 St Magaret's R.	1 & 2 Cipgate Bungalows, Lodge Lo	St. Martin St. Co.	51 Church Lane, Deal	Ste no 89-91, Folkestone Road, Dc	Land between 5 & 6 Woodside Clos Dewert Correcon Jane River	1a Victoria Steet, Dover	Land adjacent to 57 New Street, As.	The Old Butchers, 31 High Street, v	Minters Barn, Durfock Road, Ash	Rockery Farm, Longmete Road, Pri
Decision Site Addre	4/12/2018	,6/08/2017	12/12/2017	8/09/2017	12/05/2017	2/05/2017	29/06/2017	5/06/2018	1/10/2018	3/09/2018	3/04/2018	5/05/2018	5/10/2018	3/06/2018	5/06/2018	3/04/2018		1/10/2018	\$/10/2018	5/09/2018	1,052018	5,0772018	3/08/2018	1,077/2016	5/10/2018	3/06/2018	2/08/2018	4/06/2018	\$104/2018	5/05/2018	9/08/2018	4/08/2018	5/08/2018	5/04/2018	8/10/2018	9/07/2018	5/08/2018	5,06/2018	1,000,0018	9/10/2018	7,09/2018	0/10/2018	7/05/2018	4/09/2018	9,06/2018	7/06/2018	5/08/2018	7.0272018	3/09/2018	\$4000018	1,05/2018	4/12/2018	0/11/2018	7100000	5/12/2018	\$112/2018	01000011	3/12/2018	6/11/2018	4/12/2018	2/12/2018	1,01/2019	11/01/2019 The Old Bu	3/01/2019	5/01/2019
			f	1	H	ľ	H	, F	- 0	ľ	2	2 2	- 18	ľ		۽ اد		0	-	2		10	0	7 6	100	8	2		1	N	0	e4 6	412	0	-	=	٥	2	1	8	2	8	1	0	2	٥	F	2	-	7 1	100	°	0		10	ľ	ľ	Ø		2 1	-		÷اد	18	-
APPLICATION Appn Is this a number status "windfall"	>	>	-				>->		> >	>	>	>>	>	>	× :	- >		> >	>	Α .	>	>	> >	>	>	×	Α.	-  -		>	>	>>	>	×	>	7	>	> :	>	>	>	> >	>	>	>	> >	>	>	> 3	>	· -	۸	>	- >	. >		}	>	×	> >	>	>	>>	·   >	>
TION AS	NS	W	NS	NS NS	NS.	5 2	N N	ž.	ž	5 2	ž	Z D	žŽ			3 8		ž	ž	ž		SN	3	N N	2	ž	×	S IS	ź	R	Z	Z/ S	5 2	ž	ž	NS.	ž	ž i	Z N	2	Z	ž	5 2	13	ž	3 3	3	×	1	ž Ž	ž Ž	Ň	Z	2 2	-	3	OI V	, X	N	2 2			SN		
APPLICAT	18/01052	16/01490	17/00425	17/00623	17/00134	16/01412	17/00448	18/00/65	18/00376	18/00/17	18/00104	18/00176	18/00/45	18/00348	18/00/10	17/01230		1800544	1800877	18/00837	18/10155	18/00/85	18/00/55	1800620	1800851	18/00/88	18/00/31	1800350	1800067	18/00356	18/00503	18/00/39	18/00382	17/00/52	18/00/97	17/01446	17/00931	17/00/04	1800502	18/00862	18/00809	18/00/26	1800044	18/00570	17/01462	17/01447	18/00/68	18/00/63	18/00492	18/006/8	18/00317	18/01070	18/00/28	17/00483	18/00282	18/01072	900040094	18/01029	18/00816	1800751	18/00/591	18/00678	18/01/099	18/01145	18/01308

4 of 13

	Ī							10000							L		ļ		ĺ				Ī
APPLICATION		_	Olive Authorized non-select	Bear Code	Passing Marthia	PDL Gain	Lost	remaining		Units under Phasing	Ing Phasing	ing Phasing	Phasing	Phasing F	Phasing Phy	Phasing Phasing	uing Phasing	g Phasing	Phasing 1	Phasing	Phasing Pt	Phasing U	Units phased
number	status "windfall"	fall" date	ane wante sector allon			(Y/N) remaining	g remaining		started cons	construction 2019/2	-									_	_		beyond 2032/33
18/01227	A On	11/01/2018	11/01/2019 S Allenby Avenue, Deal	CT14 9AZ 636976	151941	N	1	1	0														0
18/01197	۸ On	303/01/2018	C3/01/2019 28 Templar Street, Dover	CT17.08P 631208	141954		3	1 2	0	2	2												0
	, on	15/02/2018	15/02/2019 Quietways, The Avenue, St Margarets	CT15 68E		z	0	1	۰	-	F												0
18/01147	. A	15/03/2015	15/X3/2019 13 Castle Stre et, Dover	CT16 1PT 632127	27 141595	>	2 0	2	2	0		2											0
18/01157	A SN	05/02/2018	05/02/2019 49-51 High Street, Dover	CT16 1EB 631433	33 141853	٨	2 0	2	2	0													0
	A SN	26/03/2019	26/03/2019 Swinge HI Cottage, Hust Lane, Capelle Feme	CT187EZ 624549	139652	>	0	1	ŀ	0	ŀ												0
18/00949	. A	06/02/2015	06/02/2019 Part of Piglet Place, Reming Road, Barnsole, Staple	CT3 1LG		>	0	1	٠	0		-											0
18/01230	. ×	08/02/2018	08/02/2019 122 London Road, Dover	CT17 0TG 630813	142558	<b>&gt;</b>	2	-	-	0	-												0
	. ∀	11/02/2015	11/02/2019 51A Salisbury Road, Dover	CT16 1EX		>	0	-		0	-												0
	∆	11/03/2019	3 London Roa	CT17.0SF 630003	143225	z	°	-	0	-	-			ľ		L		L	l				٥
18/01357	>	18/03/2019	9 1 Sydney Road, Deal	CT14 9JP 636569	150691	z	0	+	٠	0													0
	A SN	19/03/2019	9 84 Leyburne Road, Dover	CT16 1SH 632055	141901	>	0	-		0	-												0
	A SN	25/03/2019	wed no bred	CT3 2DG 628963	33 158176	z	0	1	ŀ	0	L	ŀ											0
	NS	25/03/2019	9 The Chalet & Miners Land between Claremont Road, Kingsdown	CT14 8BU 637340	148757	z	0	1	٠	0		-											٥
	A SN	20/02/2019	0 Chequer Li	CT3 2ET 628566		z	0	-		0													0
	A SN	26/02/2019	9 1 Hamet House, Hamet Street, Sandwich	CT13 9ES 632938	38 158236	^	2 0	2	2	0		2											0
	. A	25/02/2019	9 60 Granville Road, StMargare & Bay	CT15 6DT 637088	144929	z	-	0	۰	0													0
	> on	27/03/2019	9 Ashen Tree House, Ashen Tree Lane, Dover	CT16 1QL 632180	30 141647	>	0	-	0		-												0
	A SN	07/02/2018	07/02/2019 60 Nursery Lane, Whitfield, Dover	CT16 3EX 629827	27 145381	N	1	1		0													0
1900094	٨	21/03/2019	9 365 Middle Deal Road, Deal		152032	٨	1	1	-	0	L			l	H	L		L	Ĺ			ŀ	٥
	A SN	13/02/2018	13/02/2019 4A Berich Street, Dover,		Н	٨	5 2	8	3	0	L	8											0
	A SN	19/02/2018	19/07/2018 Barn at Appletree Farm, Stourmouth Road, Preston	CT3 1HP 625160	161466	٨	1	1		0													0
17/00464	A SN	21/05/2018	21/05/2018 Land at Cam Hill Farm, Westoo urt Lane, Shepherdswell	CT15 7PU		^	1	1	+	0													0
	A SN	15/11/201	15/11/2018 Walletts Court, Dover Road, West Ciffe	CT15 6EW 634907	77 144743	z	1	1	+	0	-			l	L								0
	A On	23/12/2016	23/12/2016 Woodside Residential Home, Whitfield Hill, Whitfield	CT1638E 629392	143751	z	0	00	0	80	L	80											0
18/00950	A SN	30/11/2018	30/11/2018 313 Dover Road, Walmer	CT14 7NS		٨	1	1		0													0
	A SN	30/04/2018	30/04/2018 Cld Rectory, Church HII, Eythorne	CT15.4AE 627994	149647	>	0	6	6	0	L		5										0
								0						l	L								0
								0															0
			ADD NEW LINE ABOVE THIS LINE IF REQUIRED					0															0
TOTALS						*	4562 42	2 4498	3876	929	571	733	779 585	373	182	32	92	6 56	36 32	8	52	52	0
												1									1		1

age 5 of 1

Policy/Site Reference	Site Address/Location	Easting	Easting Northing	PDL (Y/N)	Remaining Units	Phasing 201920	Phasing 2020/21	Phasing F 2021/22	Phasing P 2022/23 2	Phasing P1 2023/34 20	Phasing Ph 2024/25 20	Phasing Ph 2025/26 203	Phasing Ph. 2026/27 203	Phasing Ph 2027/28 20	Phasing P1 2028/29 20	Phasing F 202930	Phasing 2030/31	Phasing 2031/32	Phasing 2032/33	phased beyond 2032/33	
					1																_
AYI	North of Aylesham	623480	152820 G	9	0	İ	l	İ	t	20	1	8	+	100	9	9	03			Ĭ	0 0
CP11	Whitfield	630130	П	3 5	4267	İ	t	İ	t	8	Я	3 8	S	3 8	8 8	RS	R S	95	95	3.767	d.
840	Dover Waterfront	631846	П	PDL	566	Ī	t	t	t	t	53	23	23	23	¥	t				ľ	1-
83	Mid Town	631797	141818 PDL	PDL	100											33	33	34			
143	Chariton Green Sorting Office	631489	14217.2 PDL	POL	0																
YY	Albany Place Car Park	631829	141243 PDL	PDL	15						15										
9/1	Manor View Nursery, Lower Road, Temple Ewel	628679	14407.7 PDL	PDL	11		so.	9													0
9/1	Adjacent to the former Melbourne County Primary School	631127	143835	9	10											s					0
147	Former TA Centre, Landon Road,	631031	142275 PDL	PDL	10											15	15				0
178	Coombe Valley	629745	142037	10d	392		Ħ	H	H	H	40	9	09	8	H	H				0	-
071	Buckland Paper Mill	630457	142856 PDL	PDL	150					1	38	25	88	88	1	1				Ĭ	_ 1
1410	Factory Building, Lonne Road	630921	142534 PDL	PDI.	60															Ü	0
1410	land off Dunedin Drive	631088	143130 PDL	PDL	90						- 00										- 0
1410	land off Wycherley Crescent	630815	143808 G		10						10									0	0
1,410	Westmount College, Folkestone Road	631062	141383	10d	100				l	H	22	22	22	22	H	H	Ī			ľ	1-
1410	Old Park, Old Park Hill (Elyslum park)	630445	143740 G	g	0																0
1412	Land to the north west Sholden New Rd (Sholden new Relds)	635577	152696 G		0															Ü	

Policy/Site Reference	Site Address/Location	Easting	Easting Northing	PDL (Y/N)	Remaining Units	Phasing 201920	P hasing 2020/21	Phasing 2021/22	Phasing P 2022/23 2	Physing Ph 2023/24 20	Phasing Ph 2024/25 202	Phasing Phas 2025/26 2026	Phasing Phasing 2026/27 2027/28	ng Phasing 28 2028/29	Physing 2029/30	Phasing 2030/31	Phasing 2031/32	Phasing 2032/33	Units phased beyond 2032/33
1,413	Land between Deal and Sholden (Timperly Place)	636207	152573 G	g	0														0
1/04	51-775tation Road, Walmer, Deal	636388	149944 G	ø	0														0
LAIS	Stalco Engineering 126 Mongeham Road	635248	151819 PDL	PDL	36		10	2.5											0
LAIS	Former Deal County Primary School	636793	151659 PDL	JOA .	0														0
LAIS	Land to the rear of 133-147 St Richard's Road	636020	151010 G	9	0			10	11										0
1416	Land west of St. Barts Road and South of Woodnesborough Road (Abbey Homes)	632503	157447 G	g	120			20	05	8									0
1,447	Land adjSandwich Technology School, Deal Road	632902	157121 G	9	9					30	30								0
1420	land at Orequer Lane, Molland Lea, Ash	628670	158906 G	g	0														0
1.42.1	Land between Cherry Garden Lane and 79 Sandwich Road, Ash	629468	158316 PDL	PDL	8						17	17	16						0
1/52	Land at Millfield, Ash	628381	158112 6	9	0														0
1.423	Former Council Yard, Moland Lea	628624	158825 PDL	PDL	s					9									0
1.423	67-99 Sand wich Road, Ash	629658	158373 PDL	PDL	0														0
1/423	Land at The Vineries & 111 and New Street, Ash	629709	157935 G	9	0														0
1.423	Guilton Farm, Guillon	628002	158261 PDL	PDL	0														0
1.42.4	Land to the south of New Dover Road, between Capel Court Caravan Park and Helena Road, Capel (Jarvis Homes)	625436	138646 G	g	0														0

2007.007.00

Policy/Site Reference	Site Address/Location	Easting	Northing	PDL (Y/N)	Remaining Units	Phasing 201920	Phasing 2020/21	Phasing 2021/22	P hasing 2022/23	P hasing 2023/24	Phasing 2024/25	Phasing 2025/26	Phasing 2026/27	P hasing 2027/28	Phasing 2028/29	Phasing 2029/30	Phasing 2030/31	Phasing 2031/32	Phasing 2032/33	Units phased beyond 2032/33
1.42.5	land to the north of the junction of Capel Street and Winshouse Lane, Capel le Feme	625088	139470 G	9	0															0
1.426	Land between 107 & 127 Capel Street, Capel	624935	139244 G	9	40						12	11	11							0
1,42.7	Gore Field, Gore Lane, Eastry	630473	154935 G	g	0															0
1728	Eastry Count Farm, Eastry	631163	154900 G	g	0															۰
1429	Eastry Hospital, Eastry	630787	154561 PDL	POL	0															0
1,430	The Old Chalk Pit, Heronden Road, Eastry	630129	154417 PDL	PDL	20						10	10								0
1/30	land to the west of Gore Lane	829069	155221	9	0															0
1,432	land off Mill lane, Sheph erdswell	626483	147958 G	o	0											v	15			0
1,43.2	land at 4 Mill Lane	626271	147820 G	g	0															0
1/33	Buildes Yard, 67 High St, Wingham	624401	157660 PDI	PDL	0															0
1,433	land North of Colege Way	624459	157354 G	9	0															0
1.633	Land to the south of Staple Rd and north of Goodnestone Road	624589	157103 G	9	0															0
1784	Land north of Langdon Primary school, East Langdon	633435	146388 G	9	0 5						5	Ş	ş							0
697	Editional of multiplity, Editional of	035330		ž	8	Ī				İ	a a	2	3	1	ĺ	ĺ			1	

age 8 of 13


Parkening   Park	H	_								١	ĺ				١			
inventional Live Severithis Live, Diregion Land sigherer to Nomesia, Eritorne Land sigherer to Nomesia, Eritorne Land sigherer to Nomesia, Eritorne Land sigherer to Shaph retirement of Land sigherer to Shaph retirement of Land six Northourne Road, Great Mangaham Farm, Cherry Live Const Mongaham Farm, Cherry Live Mangaham Farm, Mongaham Rai Land Adense Alex Cottage and Walabab Gent Mongaham Farm, Mongaham Rai Land Adense Alex Cottage and Walabab Gent Mongaham Farm, Mongaham Rai Land Adense Alex Cottage and Walabab Gent Mongaham Farm, Mongaham Rai Land Adense Alex Cottage and Walabab Gent Mongaham Farm, Mongaham Rai Land Adense Alex Cottage and Walabab Gent Mongaham Farm, Mongaham Farm, Mongaham Farm, Mongaham Farm, Mongaham Farm, Mongaham Farm, Mongaham Farm, Mongaham Farm, Mangaham Farm, Mangaham Farm, Cottage and Walababab Gent Mongaham Farm, Cottage and Walababab Gent Mongaham Farm, Mongaham Farm, Mangaham	No.	hing (Y/N)	L Remaining 4) Units	Phasing 2019/20	Phasing 2020/21	Phasing 2021/22	P hasing 2022/23	Phasing 2023/34	Phasing 2024/25	Phasing 2025/26	Phasing 2026/27	Phasing 2027/28	P hasing 2028/29	Phasing 2029/30	Phasing 2030/31	Phasing 2031/32	Phasing 2032/33	Units phased beyond 2032/33
Sweetstear to the property of		14953.2 G	0															
Land subject to homeotic Entrome and subject to homeotic Entrome land subject to Nomeotic Entrome land subject to 3 Shiphrethous Rid, Entrome Land shorthourne houd Great Land at Northourne houd, Great Land at Northourne houd, Great Land shorthourne houd, Great Land shorthourne houd, Great Land shorthourne houd, Great Land shorthourne houd, Great Land shorthourne houd, Great Land shorthourne houd, Great Land shorthourne houd, Great Land shorthourne houd, Great Land shorthouse houd, Great Great Mongalham No.		15052 5 G	8						17	17	16							
Land selected to formedia. Epithorne Land selected to formedia. Epithorne Land selected to 3 Shelphed benefits, formered Land shorthourne food, Great Mongetism Mongetism from Cherry lane Gest Mongetism from Cherry lane Land Selected benefits from Shorthourne Mongetism from Mongetism fall Land Selected benefits Cottage and Walkbade Gest Mongetism for Cottage and Wa		149617 G	25						s		0	v	ı,					
Land to east of Authorities Bill, Eythorwe Land subject to 1 Stephinstowell Rd., Eythorwell Land subject to 1 Stephinstowell Rd., Eythorwell Land Authorities Rad, Good Mongeloum Farm, Mongeloum Farm, Mongeloum Farm, Mongeloum Farm, Mongeloum Farm, Mongeloum Farm, Mongeloum Rd., Cottage and Walkehad Geord Cottage and Walkehad Geord Cottage and Walkehad Geord Mongeloum Rd.		149617 G																
Land stillbeer to 2 Stepherdraet Md.  Epinzane Land at Northbourne hoad Great Land at Northbourne hoad Great Land at Northbourne hoad Great Land Mongelham Farm, Cheny Live  Mongelham Farm, Mongelham Rd  Land Steene Mac Cotting and Walkehad  Genetifongene and Cotting and Walkehad  Genetifongene		149938 G	0															
Lond at Northourne hast Great Mongatham Term, Cheny Lane Great Mongatham Term, Cheny Lane Mongatham Term, Mongatham Na Lond Termen Along Term Na Lond Termen Along Term Na Lond Termen Along Term Na Control Termen Along Term Na Lond Termen Along Term Na Control Termen Along Termen Na Control Termen Along Termen Na Control Termen Along Termen Na Control Termen Na		1495816	0															
Great Mongels ann farm, Cheny Line Mongelstann Farm, Mongelstann Rid  Land Telebrews nicker Cottage and Web Bed Great Mongelstann Great Mongelstann		151575 G	0															
Morgeham Fam, Mongehan Rd Land beween Alice Cottage and Walkead Great Morgeham		151268 G	0															
Land between Alice Cottage and Wals lead Great Mongel-an		1515016	٥															
		151346 G	٥															
Land between the village hall and The land between the village hall and The 637904 (A38)		14838 5 PDL	0															
Land between innistree and Glen Lodge, Glen B. Kingsbown Glen B. Kingsbown		148634 G	0															
Land adjacent to Box Tree Cottage, 1A3.9 Hangmans Lane, Ringwould 635718		148256 G																

100000

Policy/Site Reference	Site Address/Location	Easfing	Easting Northing	(V/N)	Remaining Units	Phasing 201920	P hasing 2020/21	Phasing 2021/22	Phasing P 2022/23 2	Phasing P1 2023/34 20	Phasing Pha 2024/25 202	Phasing Pha 2025/26 2021	Phasing Phasing 2026/27 2027/38	p Phasing 728 2028/29	ing Phasing 29 202950	9 Phasing 0 2030/31	Phasing 2031/32	Phasing 2032/33	Units phased beyond 2032/33
1440	Land at Canterbury Road, Lydden (Pentland)	626686	14552.7 G	9	0														0
1.461	Prima Windows, Eas de Street, Norington	626333	152171 PDL	PDL	SE .					15	20								0
LA62	land at Lynton Mill Lane	92929	1520716	g	0														0
1.443	The Paddods, Town send Farm, St Mangarets at Oliffe	635759	1448276	9	0														0
1464	tand at the junction of Station Rd and Nelson Park Rd	635266	145614 G	9	0														0
1.445	land to the west of Orchard Lea, The Street	626911	156602 G	g	0														0
1446	Land between Stoneleigh and Mine Acres, The Street, Woodnesborough	630915	156866 G	9	0														0
1447	Land at Laslett's Yard and adjacent. Beacon Lane, Woodnes borough	630669	15692 8 PDL	PDL	0														0
WDF01	Bioley Nursery Development 63351	633517	156216 PDL	PDL	0														0
	ADD NEW LINE ABOVE THIS LINE IF REQ	UIRED																	0
TOTALS					6629	•	15	61	61	186	358	336	284	326	22	148 14	148	88	3,767

ge 10 of 13

The control of the	13/007 98 14/01115 16/01161 16/001 80 15/001 33		Sire Aristoscal position	É	Faction	Morthing	PDL	in I net	
With Control Bank Michigan	14/01115 18/01350 16/00161 16/00180 15/01133	^	G7 & G74 High Street Windham	88	674417		-	-	-
The control of the	18/01350 16/01161 16/00180 15/01133	. >	E	CT16 3HL	629920	145702	z	2	
1	16/02161 16/02180 15/01133		North Court Cottage, West Stourmouth	CT3 1HT	625645	163025	٨	2	
March 11 Bit Bit Avenus March Carlot State Promote November   Child State	15/00133	N	Bisley Nurs ery, The Street, Worth	CT14 0DD	633517	1	z	60	
Market   10 to 1	15/01133	z	Aylesham Village Expansion, (Phase18), Aylesham (Barratt Homes)		623388		z	94	
The control of the		z	Files Louis and Louis and Louis and Village Expansion (Apresion), Clip Solve (February).		623300	152785	z	5.1	
The control of the							H	L	
Control of Control o	16/00985	Z	Phase 182 & IB3 Aylesham Village Expansion, Aylesham (Persimmon Homes)		623279	152621	z	96	
1.	15/012.25	z	Land adjoining Mill Fled, New Street, Ach, C13, 280	CTAFED	785679	138121	2 2	010	
1	16/00531	2 >	Land as thest add, the solds tast talligodi, CTLS 5/6	OT43 ODV	630073	155317	2 2	1 0	
1   100	17/00/68	ļ	Site at 3 Malyern Meadow. Temple fivel	CT16.34H	639180		2	-	
1   Comparison	13/00261	z	Former Barwick Site, Coombe Valley Road, Dover, CT17 0EY	CT17 0EY	630616		>	60	
10   10   10   10   10   10   10   10	1600017	٨	Land at North Barrack Site, (East Section) Trafalgar Drive		637540	151660	Α.	*	
1   10   10   10   10   10   10   10	16/00172	٨	6 Park Avenue, Dover,	CT16 1ER	631743	142025	٨	2	
11   11   11   11   11   11   11   1	17/00054	۸.	Site at King Lear PH, Old Folkes tone Road, Aycliffe	CT17 9HB	630594	140068	> :	-00	
1.   Lond Town of All Carling Burd & Device Burd Carlot Burd   1717 (20) (20) (20) (20) (20) (20) (20) (20)	1800596		9 St James Street, Dover	CT16 100	632203	141514	<b>,</b> ;	7	
13   10   10   10   10   10   10   10	17/01502	- 5	11 Maison Dieu Mace	CITO IDA	631536	141803	-	4	
111.20   110.00   1	17/013/60	ļ	28 Priory Hill	CT17 DAA	631443	141775	: >	, 2	
1	17/00903	_	erside,	CT16 1PT	632098	141569	>	m	
A Company of the Company of Com	17/00489	٨	Hall, North Milit	CT17 9RZ	631565	141406	>	4	
A Control of Control	15/005 25	N	Land south of New Dover Road, Capel-le-Ferne (Jarvis Homes)		625461	~	z	10	
Communication of the Communi	16/01211	<b>~</b>	149 Capel Street, Capel-le-Ferne, CT18 7EY	CT18 7EY	625043		z	1	
Column   C	16/01034	۸.	Land adjacent to 36 Westside, East Langdon, CT15 SIG	CT15 5JG	633481	146360	z	1	
Other Processor and Processo	15/00701	<u>,</u>	Anchorage & Collingwood Cottage, Collingwood Road, St. Margaret's at Oiffe, CT15	CT15 6EZ	635919	145997	>	н,	
Hoteloom, National Activities   11   10   10   10   10   10   10   1	13/1009/08	- >	Little Mace, Station Road, St. Walfgaret S-8f-Little, LTLS 663 Did Barn Meson Trunspand Earn Broad St Marcanata or Ciffia	CT15 OES	626730	144805	- >	4	
1   Control March College   Colleg	16/01249	,	Bad tion Bit tionsdown Board St Manageth, at Cliffs	CT16.647	635811		- >		
1   10   10   10   10   10   10   10	15/00490	_	Upper Freedown, Kingsdown Road, St Margaret's at Cliffe		636492		>	-	
2   Thronton March Cont.   1   1990	17/00698	<b>×</b>		CT14 6ER	637740	152595	>	1	
1	14/00852	Α.	22 Harold Road, Deal	CT14 6QH	637443	153891	z	1	
1	17/01400	٨	297 London Road, Deal	CT14 9PP	636305	151948	Υ	2	
The control of the	16/00282	^	Land adjacent to Wydrway, The Rise, Kingsdown	CT14 8DH	637304	148316	Z	1	
1   100	17/002 68		Forge House & land rear of Dover Road, Ringwould	CT14 8HG	635939	148092	z	1	
	18/00106	^	Hygela, 106 Wellington Parade, Kingsdown	CT14 846	637974	148816	z	1	
1, 1, 1, 1, 1, 1, 1, 1, 1, 1, 1, 1, 1,	17/00383		Land at and adjoining Gillows, Hawksdown, Walmer	CT14 7PH	636827	149843	z	1	
1   11   12   12   13   13   13   13	17/00648	۸.	32 Station Road, Walmer	CT14 705			z	1	
1   10   10   10   10   10   10   10	17/00450		Raiway Hotel, 85 Station Road, Walmer	CT14 7RL	636367	150218	>	_	
1   100	11/00430	۸.	35 Ark Lane, Deal		637493		<u>,                                    </u>	-	
1117000   1117000   111700   11700   111700   111700   111700   111700   111700   111700   117	16/00838		22, 24 & 244, Mill Hill, D831	NIE SILO	639606		- 2	,	
7   And Control Cont	1300012		Part 01, do uverpout road, vramer, bear	211112	037243		2 :	-	
The Other process and the Control Business   The Control Business	18/00/50		S13100 VET MOJICU, Wallimer', Liegii	CLIA /NS	011110	OJA SA	- 3		
The Constitution of Appendix of Part   The Constitution of Part   The Con	14/00536		Folly Cottage, 14 High Street, Wingham	CT3 1/2	624510	157260	, ,	7	
Construction   Cons	15/00/52		Red bon, Carterbury Road, wingraim	012100	624309	15/5/9	- 2	4 .	
1   20.0   20.	20,000,00	,	A THE COLD SHIP CALLS, THE SHIP CALLS	STO CELO	02520	10/000	:	+	
1	12/01204	- >	And the state format Members	VA. 2 401	634336	122200	2 >	4 0	
The STATE OF THE PROPERTY OF	15/00638	. 2	15	UL 5117	175959	147870	z	,	
Y         Protection Configuration         CT 112 PP         GLOST HOUSE           1         France Warmy and Machinery         CT 112 PP         GLOST HOUSE           1         France Warmy and Machinery         CT 112 PP         GLOST HOUSE           1         France Warmy and Machinery         CT 112 PP         GLOST HOUSE           1         France Warmy and Machinery         CT 112 PP         GLOST HOUSE           1         France Warmy and Machinery         CT 112 PP         GLOST HOUSE           1         France Warmy and Machinery         CT 112 PP         GLOST HOUSE           1         France Warmy and Machinery         CT 112 PP         GLOST HOUSE           1         France Warmy and Machinery         CT 112 PP         GLOST HOUSE           1         France Warmy and Machinery         CT 112 PP         GLOST HOUSE           1         France Warmy and Machinery         CT 112 PP         GLOST HOUSE           1         France Warmy and Machinery         CT 112 PP         GLOST HOUSE           1         France Warmy and Machinery         CT 112 PP         GLOST HOUSE           1         France Warmy and Machinery         CT 112 PP         GLOST HOUSE           1         France Warmy and Machinery         CT 112 PP         GLO	17/00548		Land adjacent to the White Horse. Church Hill. Euthorne	CT15 446	628061	959671	. >		
To your Work and State   To your Work and State   To your Work and State   To your Work and State   To your Work and State   To your Work and State   To your Work and State   To your Work and State   To your Work and State   To your Work and State   To your Work and State   To your Work and State   To your Work and State   To your Work and State   To your Work and State   To you work and state   To you work a	17/01392		Preston Garage. The Street. Preston	CT3 1DP	624974	160513	. >	-	
1   150 WE NOT LEE, NO PROPERTIES   1   150 WE NOT LEE, NO	15/00821	٨		CT3 1 DR	624787	160620	>	2	
7   The New Line & Department   7   The State of the St	16/01482	<b>×</b>	Largs, Mill Lane, Shepherdswell	CT15 7LT	659699	Ι	>	г	
V   SAME AND AND AND AND AND AND AND AND AND AND	16/00947	Å	24 Westcourt Lane, Shepherdswell,	CT15 7PT	625586	148167	z	1	
Value   Part	16/01444		Land adjacent to The Caravan, Westcourt Lane, Shepherds well	CT15 7PS	625700	147994	z	2	
1   1   1   1   1   1   1   1   1   1	16/00212	Å	Bam at Barton Farm, Westmarsh, Ash,	CT3.2LW	627410	161322	z	1	
The State Order in Patrice State State	17/00267	N		CT13 0ED	630574	155197	z	2	
The control of the	17/00731	× 3	The Diary, Drove Farm, Drainless Road, Eastry	CT13 0EA	630799	155616	z:	7	
Value   Valu	14/00642		Hammill Brickworks, Hammill, Woodnesborougn	ALC: U	625401	- 1	-	4	
1	17/00203	. ,	Daint and Statistical Statistics house, sauritiers with, April	CT2.746	678073	-	E >	1	
V   Principle Information Control Into April 18 (April 18 )   V   Principle Information Control Into April 18 (April 18 )   V   Principle Information Control Into April 18 (April 18 )   V   V   V   V   V   V   V   V   V	17/01418		30/32 The Street Ach	CT3 2FW	628632	ľ			
	16/00874	. ,	The Black Barn Mondan Court flam Ocedand I are Ash	CT321F	627357	1	. >		
1   Chronic Marches (age)   2000	17/00003	z	Orchard Lea, The Street, Staple	CT3 1LN	626911	156602	z	г	
1	1601191	z	Orchard Lea, The Street, Staple	CT3 1LN	626911	156602	z	2	
7 Th Signature   7 Th	17/01534	۸	Land adjoining Fairways, Beacon Lane, Woodnesborough	CT13 0PA	630616	156888	z	1	
11 Court was brill A John 1975   11 Court was brill A John 1975   11 STATE	18/01246	٨	37 The Street, Ash	CT3.2HH			^	1	
Marx 16 September 1 And Bill before and American Cost Floor Winstead   61333 154230   14523	18/00041	<b>×</b>	31 Dorman Avenue North, Aylesham	CT3 38P	623423		z	1	
	15/00878	z	Phase 1 & Sub Phase 1.A, WUE (land south east of Archers Court Road, Whitfield)		631123	- 1	z:	30	
Later for the state of the st	15/00256	٠.	ă.		625037		× :	17	
7 Count for Charles (1995) 7 Count for Charles (1995) 7 Count for Charles (1995) 8 Count for Charles (1995) 9 Count for Charles (	18/00199	٠,	Land on the north east side of or one load, Preston	ditto diam	624505	161483	- >	7	
Comment of Charles from the first	17/002 //	> 3	Fairview House, 22 Park Avenue, Dover	CT16 1ME	bsibeo	142272	> 2	-	
	10/00/02		Church Farm, Church Lane, west Langton	CTA OFF		İ	2 2		
	ecom/er		Carrier Inc. 4, Note Salver, ney mil	200		İ	2	4	
						İ	t	+	
				I	Ī	Ť	+	+	
				I	Ī	t	t	ļ	
				I	Ī	t	t	ļ	
				I	Ī	t	t	+	



	Phashg 2019/20	Phasing 2020/21	Phasing 2021/22	Phasing 2022/23	Phasing 2023/24	Phasing 2024/25	Phasing 2025/26	Phasing 2026/27	Phasing F 2027/28	P hasing 2028/29	P hasing 2029/30	Phashg 2030/31	Phasing 2011/32	Phasing 2032/33	Phasing 2033/34	Phasing 2034/35	P hasing 2015/36	Phasing 2016/37	Phasing 2017/38	P hasing 2018/39	Ph asing 2039/40	TOTAL
				l					l		l	l	l		l		l					
Extant Units (from Extant Sheet)	571	733	779	585	373	182	166	166	96	98	96	88	75	22	75	75	75	0	0	0	0	4,304
Local Plan Alboated sites (From Alboation sheet)	0	15	19	19	186	358	396	284	326	154	148	148	84	20	90	20	90	90	90	90	20	2,621
Any Other agreed sites (please																						
Windfalls (please input)				69	69	69	69	69	69	69	69	69	69	69	69	69	69	69	69	69	69	1,242
Total phased land supply	27.1	7.48	840	715	628	609	631	519	490	318	312	306	228	194	194	194	194	119	119	119	119	8,167
Land Use C2 (Care Homes/student accomodation) - please input																						

Summary Sheet = Full Trajectory 31 March 2 Planning Authority:

### **Appendix 3 Infrastructure Delivery Table**

Table 3.1

Infrastructure Type	Infrastructure Required	Broad Timing	Comment
Transport	Terminal 2 - Dover Western Docks Ferry Terminal (Port of Dover Masterplan)	2006-2011 2011-2016 2016-2021 2021-2026	A Harbour Revision Order was granted for Terminal 2 in November 2011 and work on the remainder of the Dover West Docks is ongoing. A new marina pier was opened in May 2019.
Transport (cont)	Package of sustainable transport measures for Dover (identified in Dover Transport Strategy)	2006-2011 2011-2016 2016-2021 2021-2026	Dover District Council, working in partnership with KCC Highways and Highways England have commissioned WSP/Parsons Brinckerhoff to prepare the Dover/Deal Transportation Study. Part of this commission involves

Infrastructure Type	Infrastructure Required	Broad Timing	Comment
			reviewing and updating the Dover Transportation Strategy and using the updated Model to test sites that have come forward through the HELAA process.
Transport	Dover town centre to Whitfield express bus link (Dover Transport Strategy)  Identification of access	2006-2011 2011-2016 2016-2021 2021-2026	Dover District Council has been awarded £15.8m from the Governments Housing Infrastructure Fund to support a Bus Rapid Transit between Whitfield, Dover town centre and Dover Priory Railway station.
Transport (cont)	Identification of access arrangements into Whitfield from A2 and A256	2006-2011 <mark>2011-2016</mark>	of a roundabout on the

Infrastructure Type	Infrastructure Required	Broad Timing	Comment
		2016-2021 2021-2026	A256 is complete and work underway on the BRT.
Affordable Housing	Provision of forms of non-market housing - the Regional Spatial Strategy seeks 30% of total housing completions to be affordable. This equates to at least 3,030 affordable homes by 2026 and 4,200 in relation to the Strategy's total provision of 14,000 homes. (see also the Strategic Housing Market Assessment)	2006-2011 2011-2016 2016-2021 2021-2026	During the monitoring period of 2018/19, 32 affordable housing units were completed. These units were completed throughout the District.
Education	New secondary school facilities in Dover and Deal	2006-2011 2011-2016 2016-2021 2021-2026	A £11m new build and refurbishment project creating state of the art facilities has recently been completed at Dover Christ Church Academy
	Primary School provision	2006-2011 2011-2016 2016-2021	Planning permission has been granted for a new primary

Infrastructure Type	Infrastructure Required	Broad Timing	Comment
		2021-2026	school on Phase 1c, of the WUE which is due to be opened by Autumn 2020. Work is underway on a replacement
			2 storey junior school building at Barton County Primary School, Dover.
Health	Replacement facility for Buckland Hospital, Dover	2006-2011	The new Community
	(PCT/Hospital Trust programme)	2011-2016	Hospital in Coombe
		2016-2021	Valley opened in
		2021-2026	June 2016.
	Two/ three new general practitioner based	2006-2011	There has been a
	facilities in Dover (PCT advice 2008).	2011-2016 2016-2021	resolution to grant
		2021-2026	planning permission
			for a new Health
			Care facility in the
			Village Centre as part of the

Infrastructure Type	Infrastructure Required	Broad Timing	Comment
			Whitfield urban expansion.
Social Infrastructure	Replacement indoor sport and recreation facility, Dover	2006-2011  2011-2016  2016-2021  2021-2026	A new 26 m district Leisure Centre opened in February 2019 which includes the first county standard eight lane competition swimming pool.
	Indoor sports facility at Aylesham (District Sport and Recreation Strategy 2008)	2006-2011 2011-2016 2016-2021 2021-2026	Phase 1 of the Aylesham Welfare Leisure Centre opened in October 2011. Phase II, the indoor sports facility, will be funded via development contributions once a significant of number of dwellings are occupied in the

Infrastructure Type	Infrastructure Required	Broad Timing	Comment
			Aylesham expansion area.
	Two artificial turf pitches (floodlight, full size) (District Sport & Recreation Strategy 2008)	2006-2011 2011-2016 2016-2021 2021-2026	Replacement of worn out facility at Dover which is still required. New facility at Sandwich, provided 2008/09.
	Adult social services - Local Hubs, day activities for older people including dementia care, Telecare services, Adult Changing Places and drop in service for people with learning disabilities, short term breaks/Training for life flats	2011-2016 2016-2021 2021-2026	During the monitoring period, there were no adult social services or local hub related projects in the Dover District however the Council is continuing to engage with KCC on the County Council's aspirations to improve services offered from Discovery Centre, so

Infrastructure Type	Infrastructure Required	Broad Timing	Comment
			it can function as a hub.
Green Infrastructure	Wetland nature reserve - Worth Minnis (Regional Spatial Strategy Policy EKA7)	2006-2011 2011-2016 2016-2021 2021-2026	Work has now been completed on this project.
	Improve condition of AONB, especially chalk grassland (Kent Wildlife Habitat Survey 2003 and Kent Downs AONB Management Plan)	2006-2011 2011-2016 2016-2021 2021-2026	Up on the Downs has created, restored and improved 175ha of chalk grassland habitat for the benefit of wildlife and people within and adjacent to the AONB, including the creation of two new nature reserves.  Kearnsey Parks HLF project is underway, which includes plans to restore

Infrastructure Type	Infrastructure Required	Broad Timing	Comment
			0.5ha of chalk grassland.
	Improve condition of Kingsdown to Walmer Local Wildlife Site (Kent Area Agreement 2008)	2006-2011 2011-2016 2016-2021 2021-2026	Management plan developed. Local progress being undertaken in discharge of a unilateral undertaking linked to planning permission DOV/1200770.
	Develop Green Infrastructure Framework	2006-2011 2011-2016 2016-2021 2021-2026	The Green Infrastructure Strategy is being updated as part of the Local Plan Review.
Utility Services	Water supply (Water Cycle Study 2008)	2006-2011 2011-2016 2016-2021 2021-2026	Discussions are ongoing with Affinity Water/Southern Water regarding the supply of water to enable the district's growth

Infrastructure Type	Infrastructure Required	Broad Timing	Comment
			aspiration to be delivered.
	Waste water system (Water Cycle Study 2008)	2006-2011  2011-2016  2016-2021  2021-2026	As above.
	Gas mains	2006-2011 2011-2016 2016-2021 2021-2026	The planning applications for Phase 1 and 1a at Whitfield include gas main reinforcement works to ensure supplies to 2,600 dwellings
	Electricity supply (EDF Energy Assessment 2008)	2006-2011 2011-2016 2016-2021 2021-2026	The planning applications for Phase 1 and 1a at Whitfield include works to an existing substation which would support some 3,000 dwellings

Infrastructure Type	Infrastructure Required	Broad Timing	Comment
Flood Defences	New flood defence system required from Sandwich	2006-2011	Sandwich flood
	to Pegwell Bay	<del>2011-2016</del>	defences
		2016-2021	were completed
		2021-2026	during the summer of 2015. In March and April 2016 the Kingsdown sea defence scheme
			was implemented.

### Appendix 4 Parish Services and Facilities

four Appendix 4 Parish Services and

**Facilities** 

# Appendix 4 Appendix 4 Parish Services and Facilities

### Train z Z z Z z Z z Z > > > $\succ$ > > > > > > Other Community Facilties z z > > $\succ$ > > > > Children's Play Area z z z > > > > Primary School Z $\succ$ > Z $\succ$ > > $\succ$ $\succ$ $\succ$ > > $\succ$ > > $\succ$ Medical Facilities Z z Z > z Z > Z Z Village Hall > > > > > > > > > Public House/Café/ Restaurant > > $\succ$ > > $\succ$ > > > > Shop Z Z z > $\succ$ $\succ$ > $\succ$ > Post Office Z Z z Z Z > Z $\succ$ Z Goodnestone & Chillenden Eythorne & Elvington Great Mongeham Aylesham Capel le Ferne Denton with Wootton Alkham Parish Council Guston Eastry Ash

### four Appendix 4 Parish Services and Facilities

z	>	>	z	z	z	z	z	>	z	z
z	<b>&gt;</b>	<b>\</b>	<b>\</b>	>	<b>&gt;</b>	<b>&gt;</b>	<b>&gt;</b>	<b>&gt;</b>	<b>&gt;</b>	<b>&gt;</b>
z	<b>&gt;</b>	z	z	z	z	<b>&gt;</b>	z	<b>&gt;</b>	>	z
<b>*</b>	<b>&gt;</b>	z	z	<b>&gt;</b>	z	Z	<b>&gt;</b>	<b>&gt;</b>	z	z
z	<b>&gt;</b>	<b>\</b>		<b>&gt;</b>	<b>&gt;</b>	<b>&gt;</b>	z	<b>&gt;</b>	<b>&gt;</b>	z
\ \	<i>&gt;</i>	, ,	, ,	<b>&gt;</b>	<b>&gt;</b>	<i>&gt;</i>	<u></u>	<i>&gt;</i>	, ,	<b>&gt;</b>
z		<u> </u>	z	z	z	z	z	<b>&gt;</b>	<b>&gt;</b>	z
<b>&gt;</b>	<b>&gt;</b>	<b>\</b>	<b>\</b>	<b>&gt;</b>	>	<b>&gt;</b>	<b>&gt;</b>	<b>&gt;</b>	>	<b>&gt;</b>
z	>	<b>\</b>	z	<b>&gt;</b>	<b>&gt;</b>	<b>&gt;</b>	<b>&gt;</b>	>	<b>&gt;</b>	<b>&gt;</b>
z	>	z	z	z	<b>&gt;</b>	>	<b>&gt;</b>	>	<b>&gt;</b>	z
z	<b>&gt;</b>	z	z	z	z	z	z	z	>	z
Hougham	East Langdon, Martin, Martin Mill, West Langdon	Lydden	Nonnington	Northboume, Little Betteshanger, Finglesham	Preston & Elmstone	Ringwould with Kingsdown	Ripple	Shepherdswell with Coldred	St Margarets	Staple & Barnsole

# four Appendix 4 Parish Services and Facilities

Stourmouth	z	z	<b>\</b>	z	z	z	z	z	z	<b>&gt;</b>	z
Sutton, Little Mongeham, Ashley, East Studdal	z	>	z	>	z	>	z	z	z	>	z
Tilmanstone	z	Y	Y	Y	Z	Y	z	٨	Z	Y	z
Wingham, Wingham Green	>-	>-	>	>	>	>-	<b>&gt;</b>	<b>&gt;</b>	>	>-	z
Wadnestoogh N	z	z	z	<b>\</b>	z	<b>&gt;</b>	z	<b>\</b>	z	<b>&gt;</b>	z
Worth, Sandwich Bay Estate	z	z	<b>&gt;</b>	>	z	<b>*</b>	<b>&gt;</b>	z	<b>*</b>	<b>&gt;</b>	z